## **Public Document Pack**



## Polling Arrangements Review Sub Committee Agenda

**Ward Maps** 

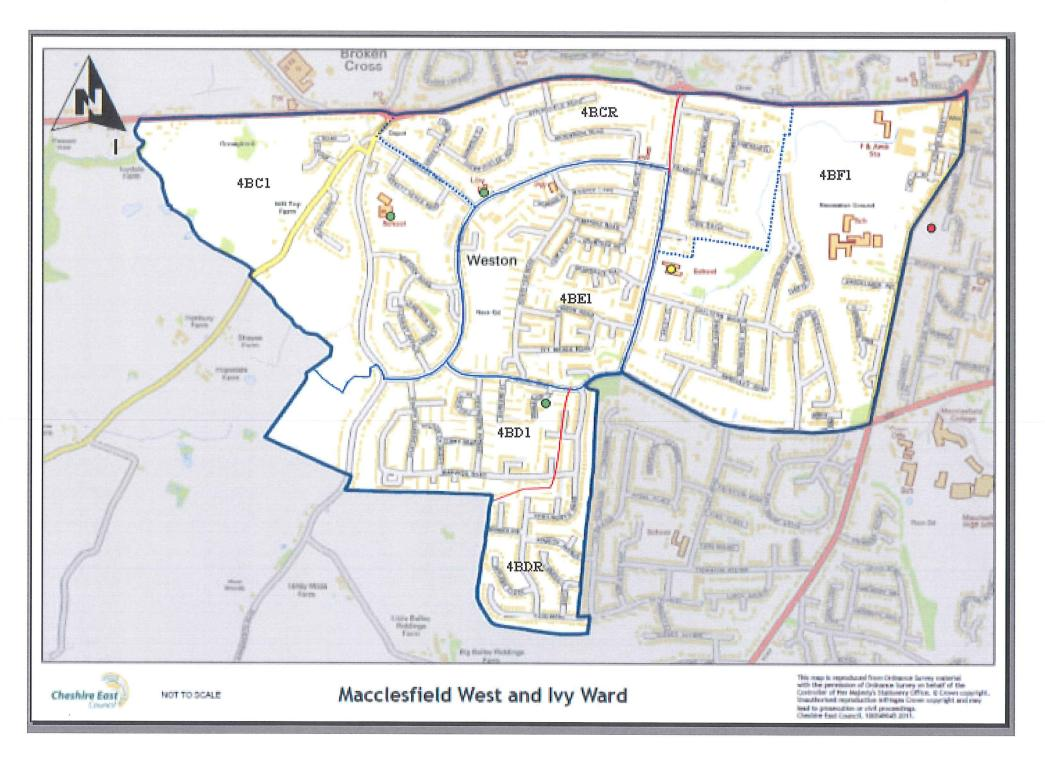
For any apologies or requests for further information, or to give notice of a question to be asked by a member of the public

Contact: Paul.Mountford Tel: 01270 686472

**E-Mail:** paul.mountford@cheshireeast.gov.uk



## Ward Map Key



Ward Boundary.

........

Existing Polling District Boundary to remain.

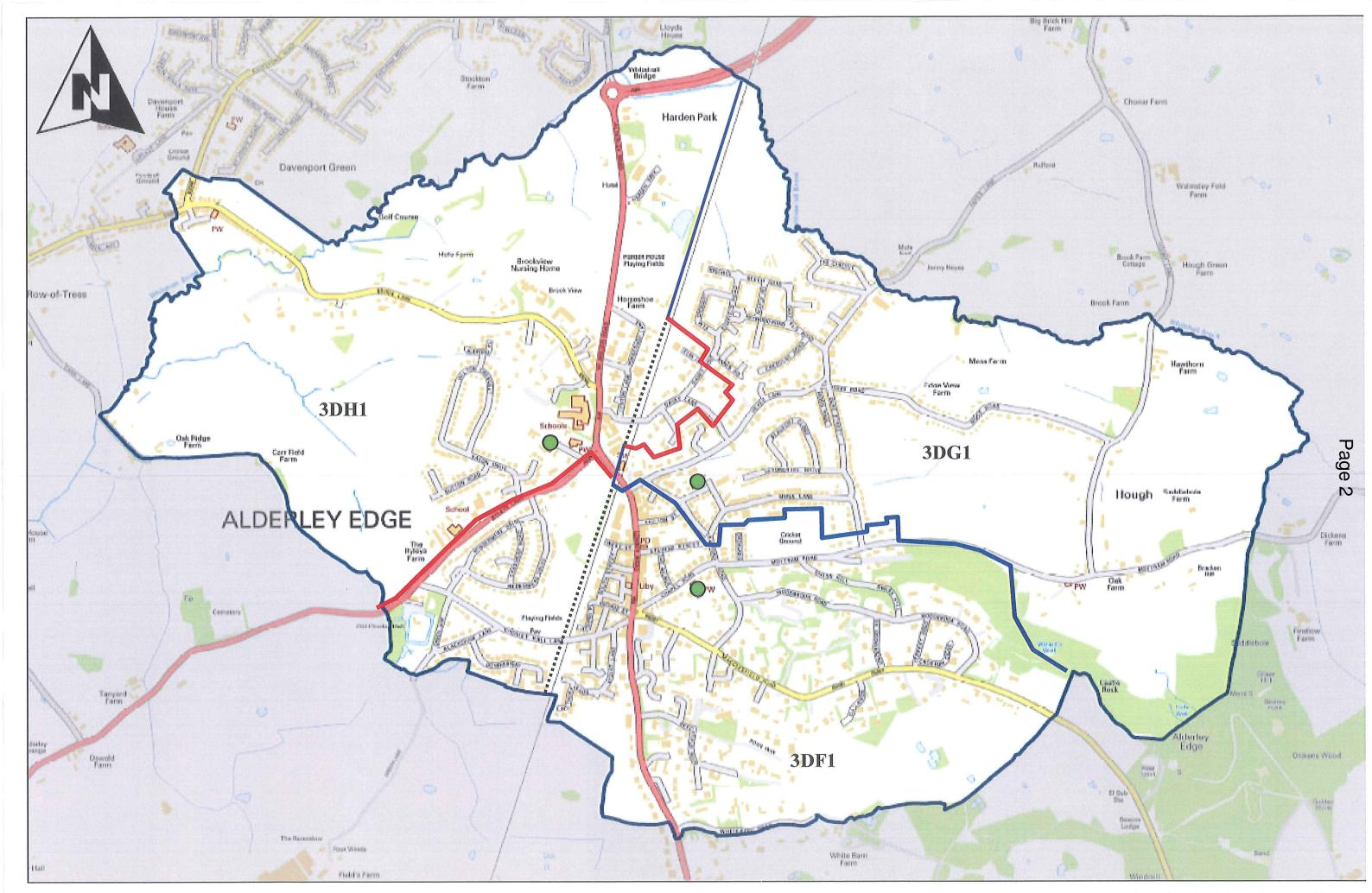
Proposed Polling District Boundary.

Existing Polling District Boundary to be removed.

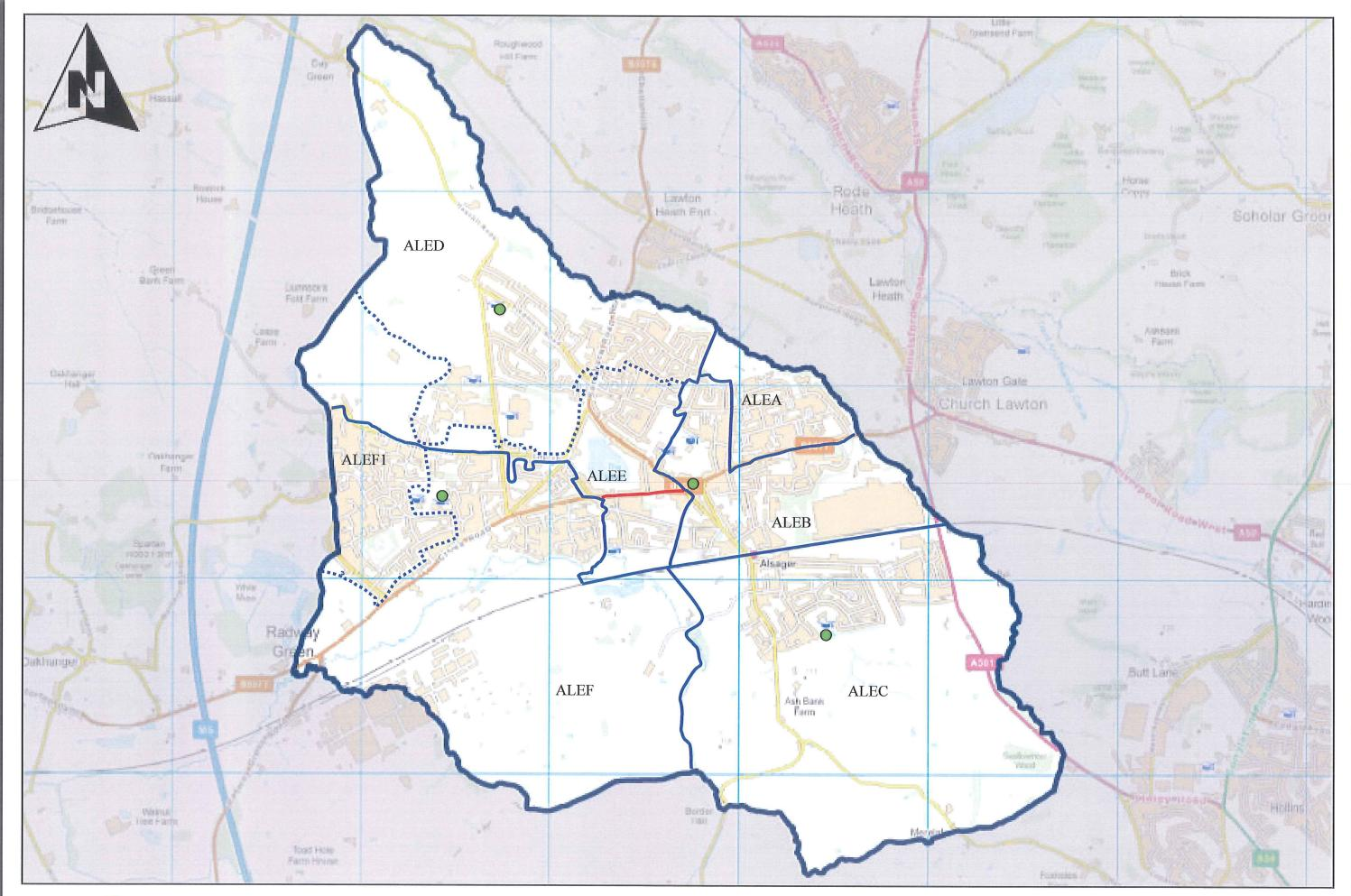
Existing polling Station (within ward)

Existing polling Station (outside of ward)

Proposed Polling Station.





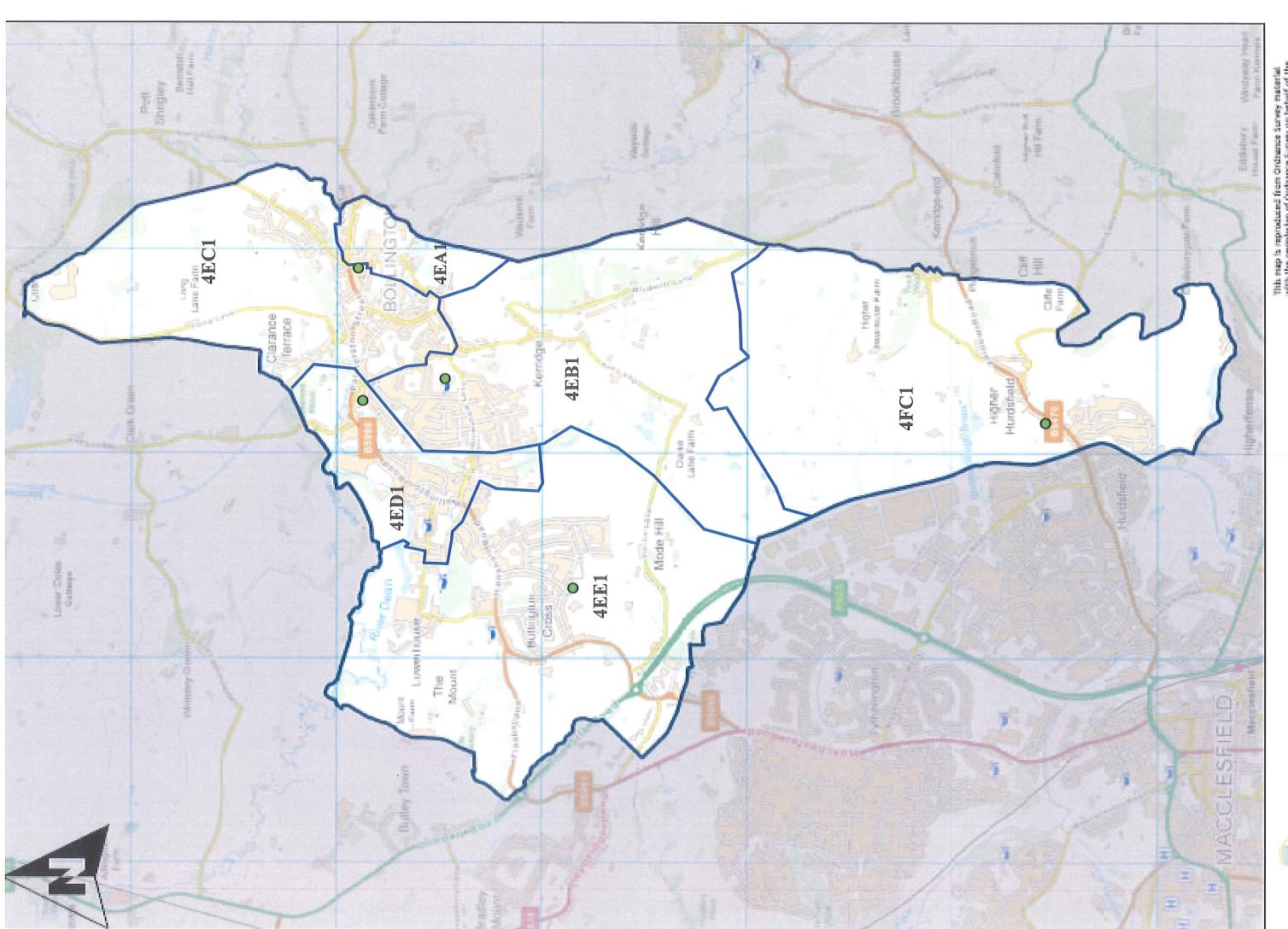




Audiam mard

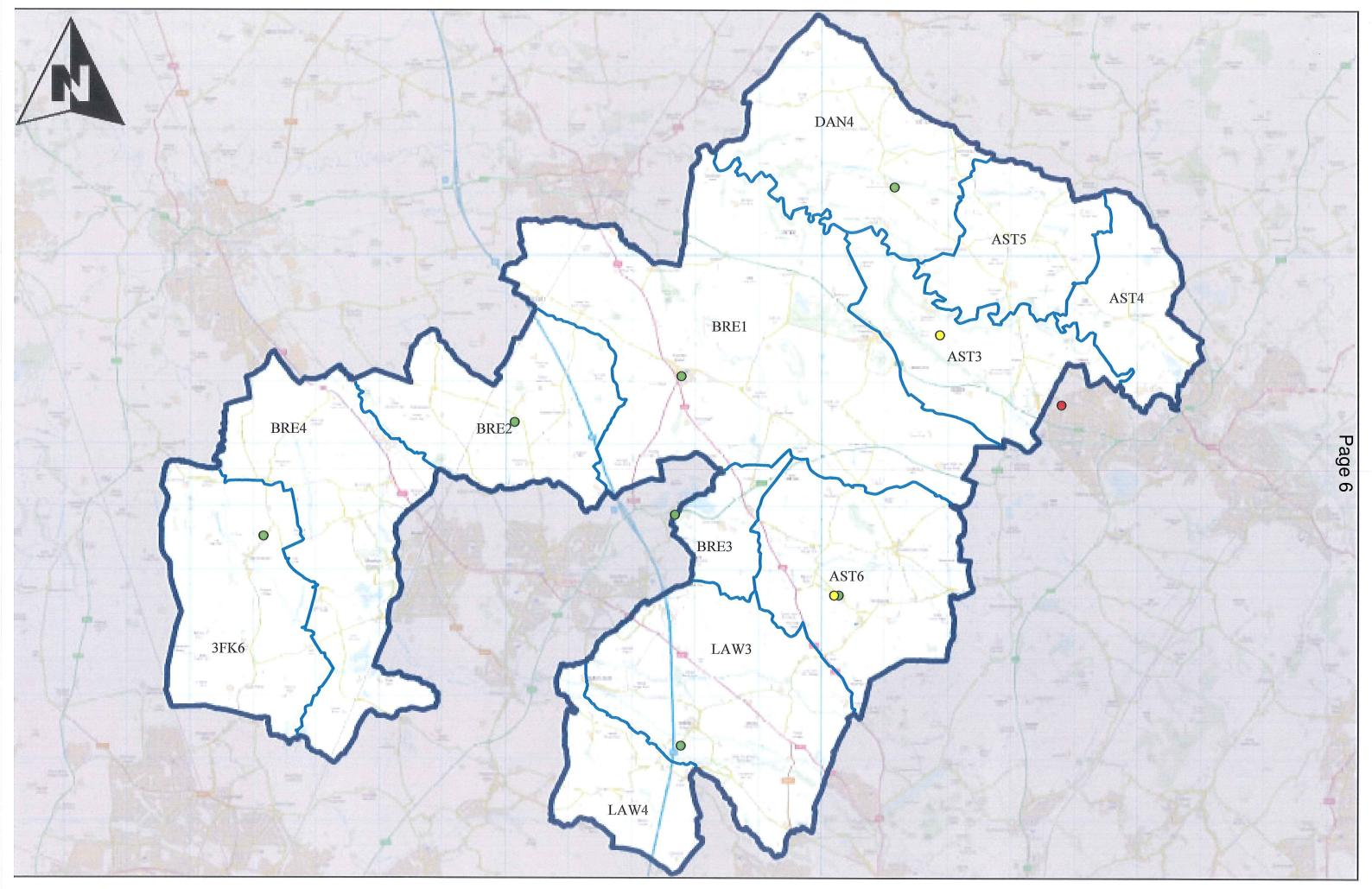




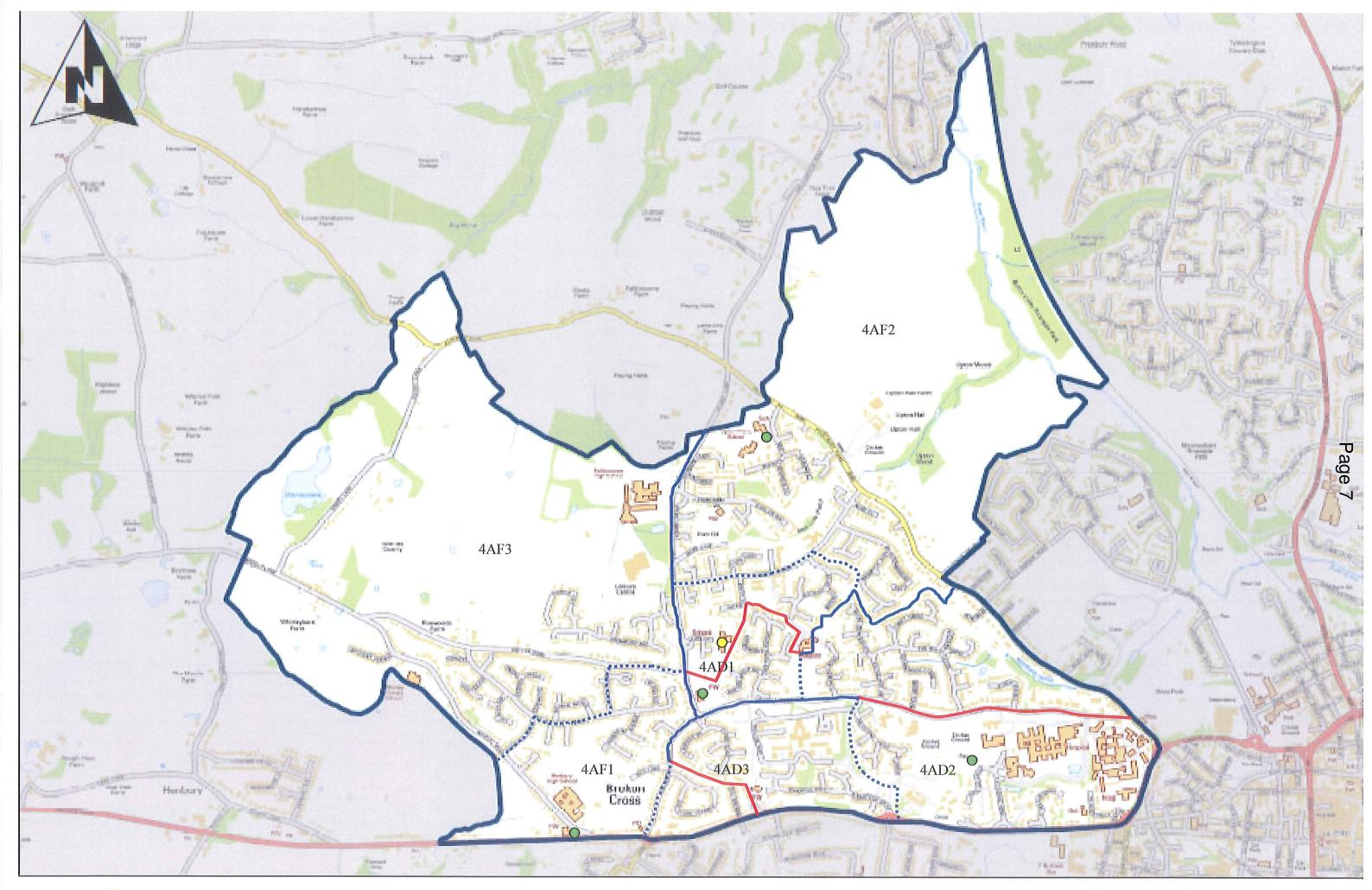




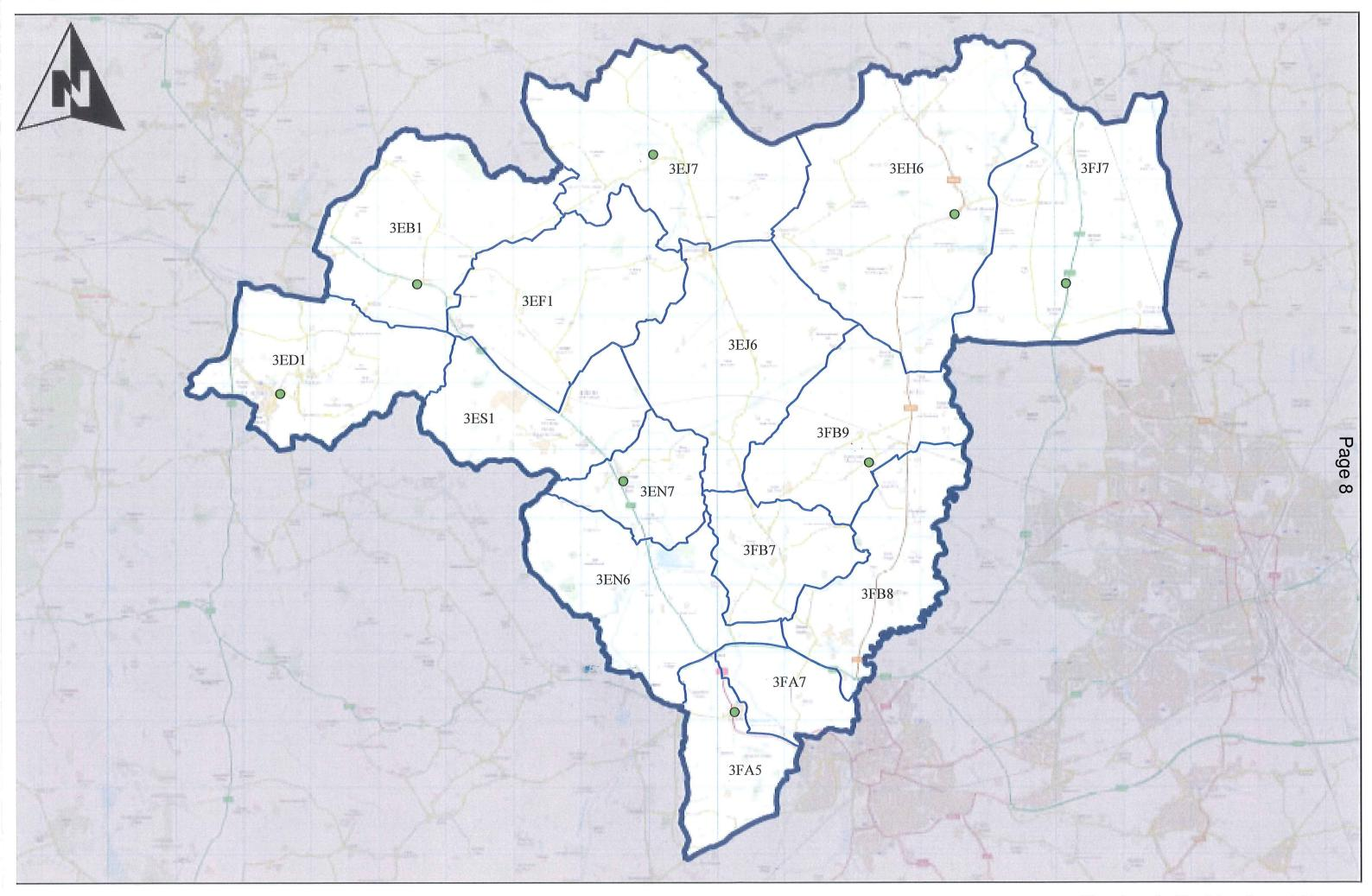
NOT TO SCALE



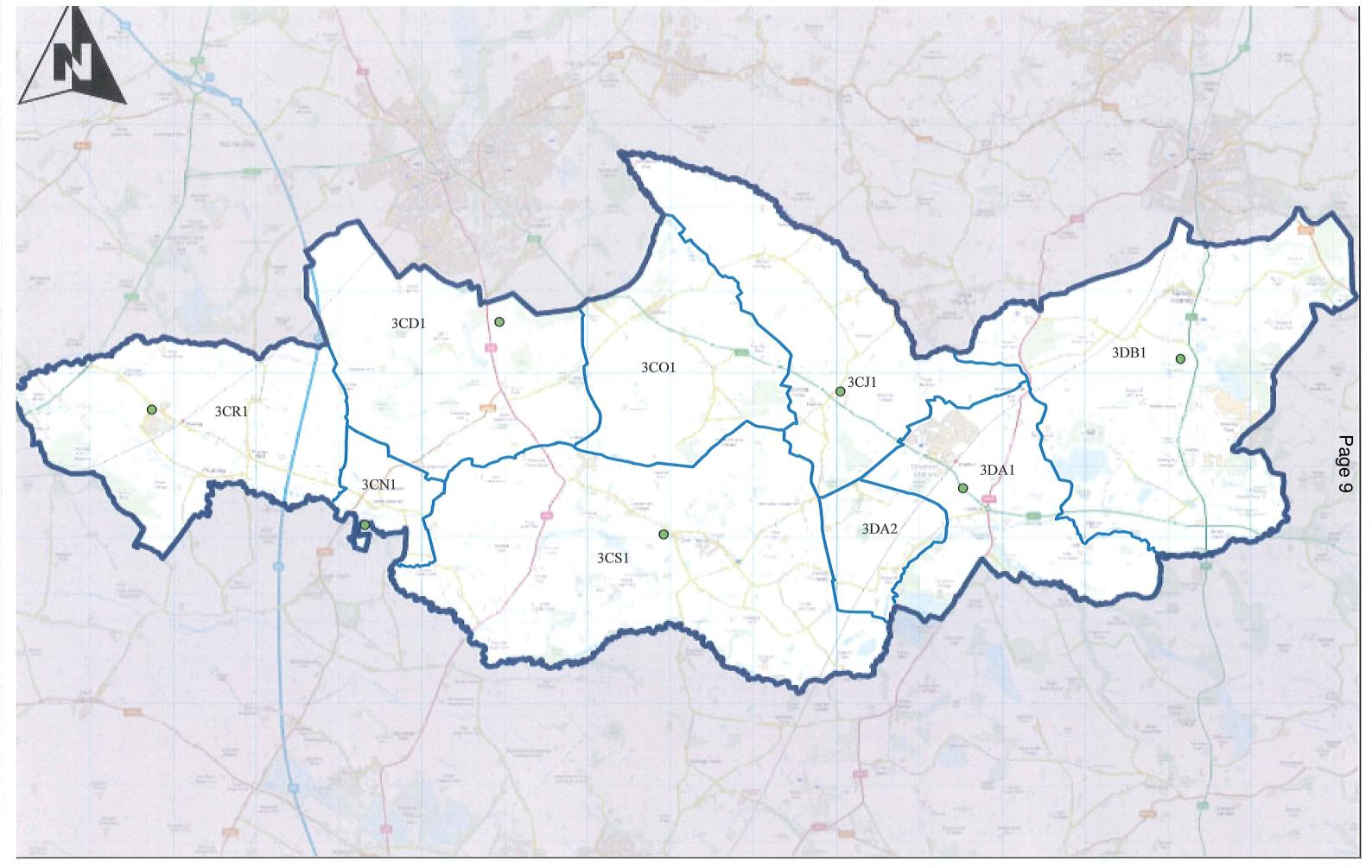










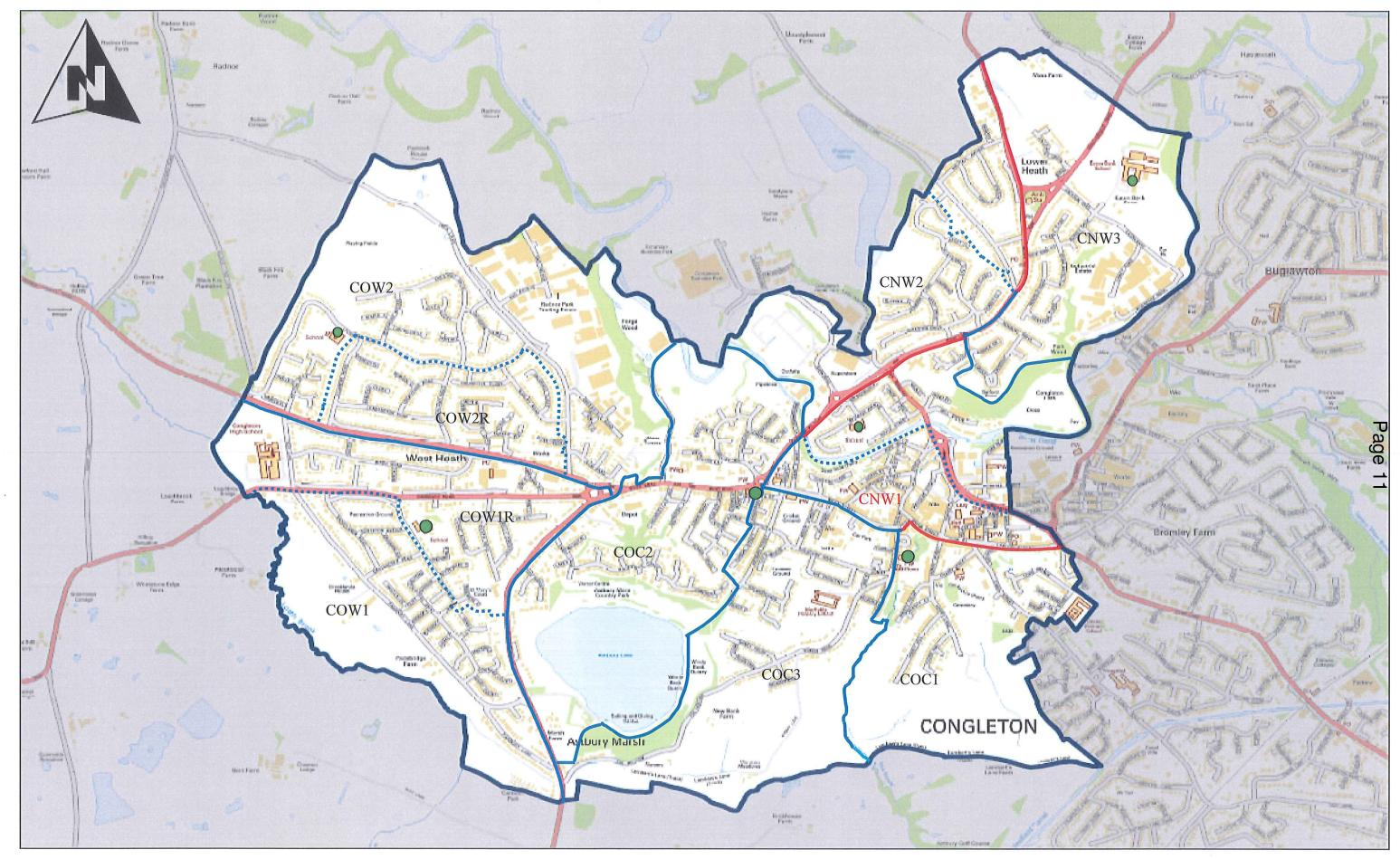




**Chelford Ward** 

This map is reproduced from Ordnance Survey material.
with the permission of Ordnance Survey on behalf of the
Controller of Her Majesty's Stationery Office. © Crown copyright.
Unauthorised reproduction infringes Crown copyright and may
lead to prosecution or civil proceedings.
Cheshire East Council. 100049045 2011.

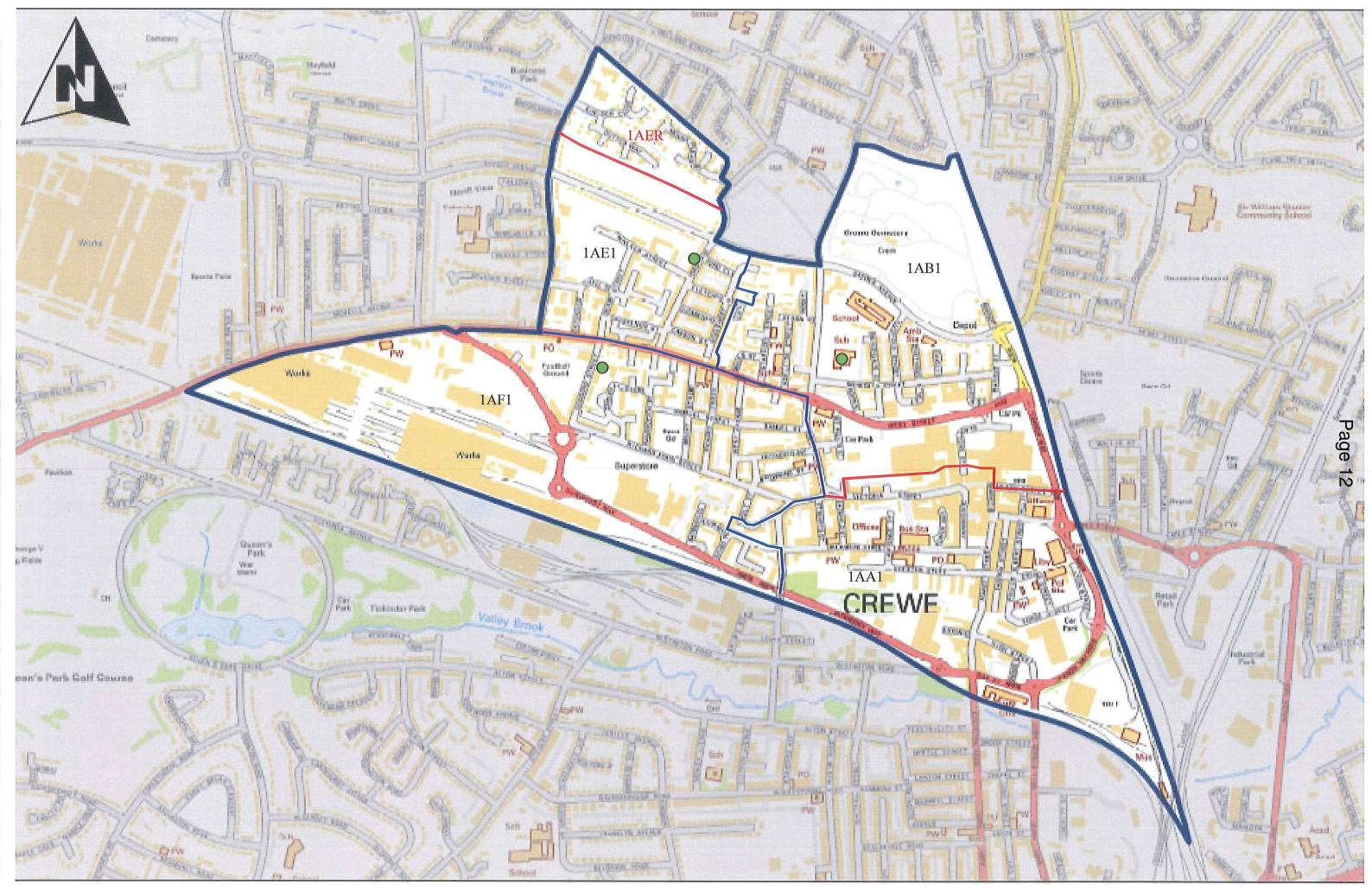






**Congleton West Ward** 

This map is reproduced from Ordnance Survey material with the permission of Ordnance Survey on behalf of the Controller of Her Majesty's Stationery Office. © Crown copyright. Unauthorised reproduction infringes Crown copyright and may lead to prosecution or civil proceedings. Cheshire East Council. 100049045 2011.



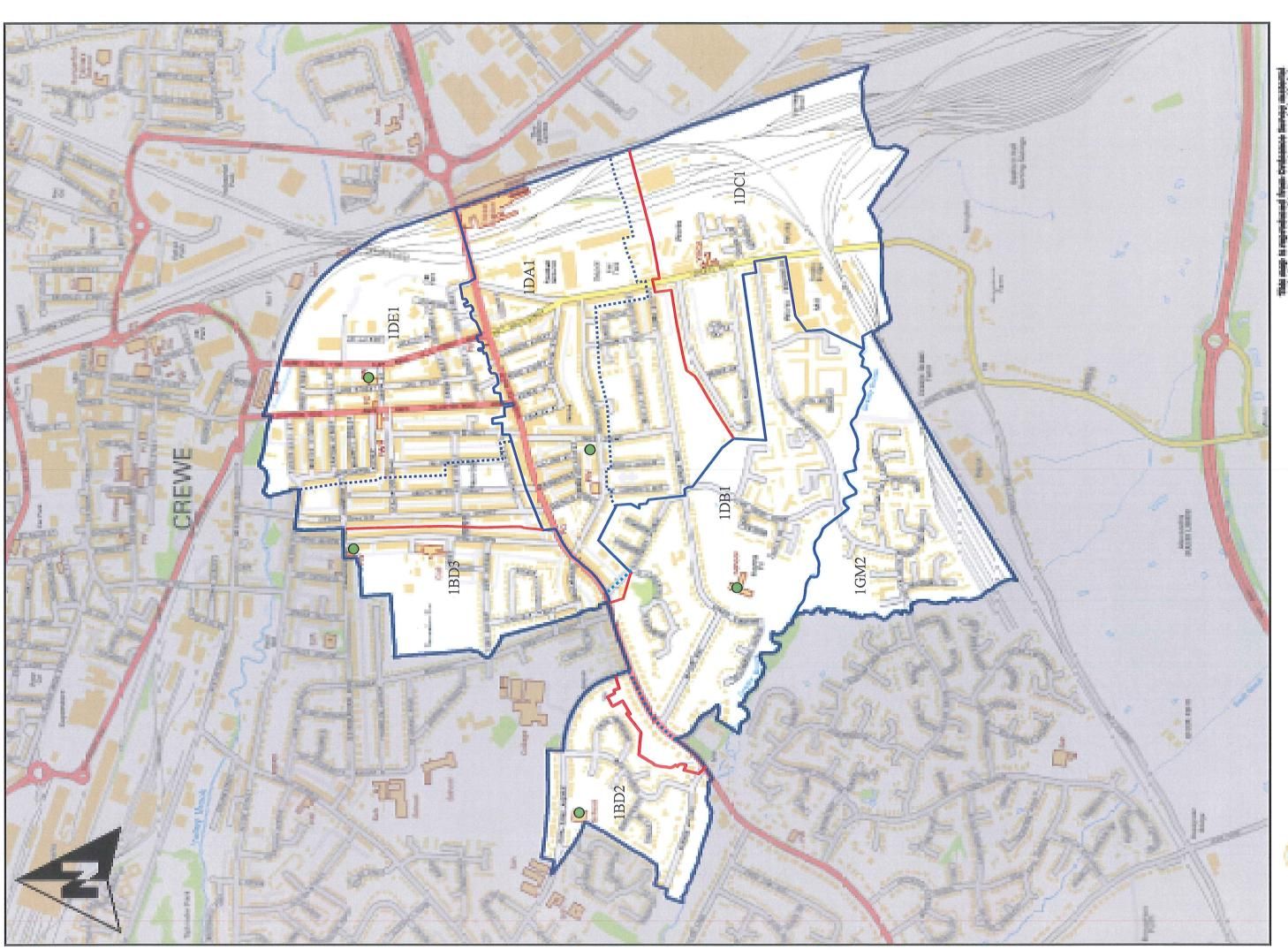




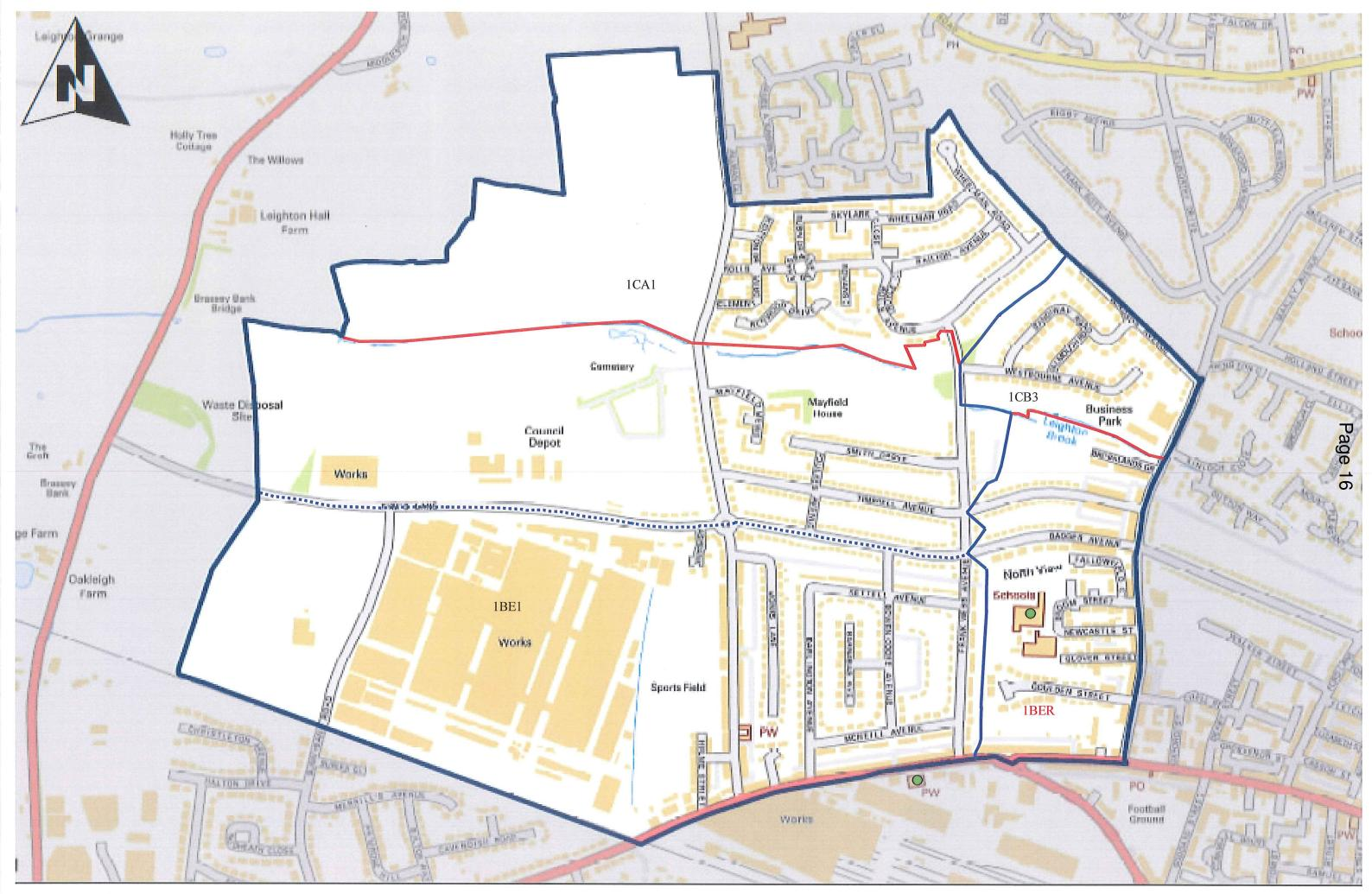


Crewe North Ward

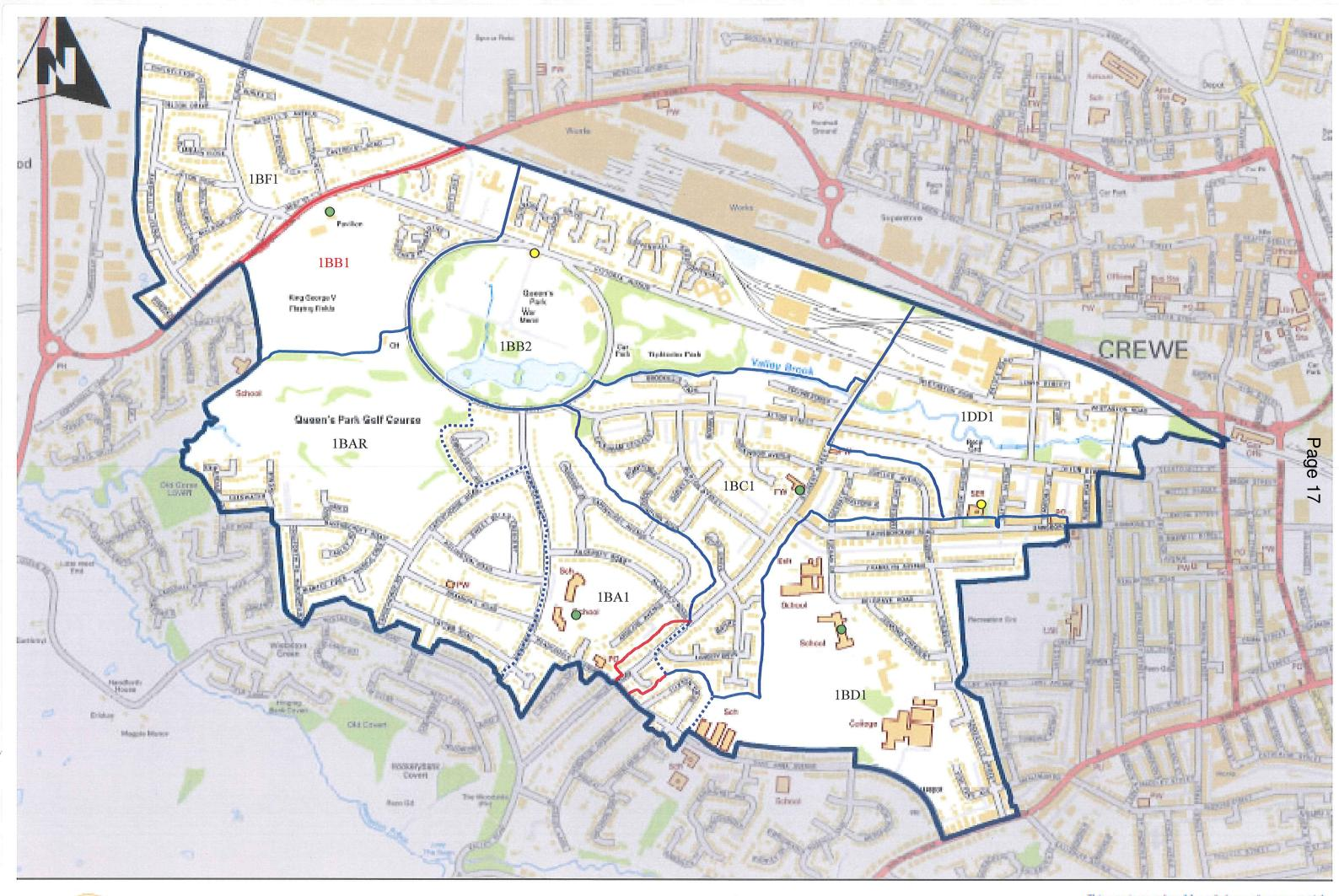
Internation to express the configuration of the permitting of the controller of the target to testing of the Controller of the target to testionery Office. It controller of the target to interpret Crown copyright and may be and to prosecution or civil proceedings.



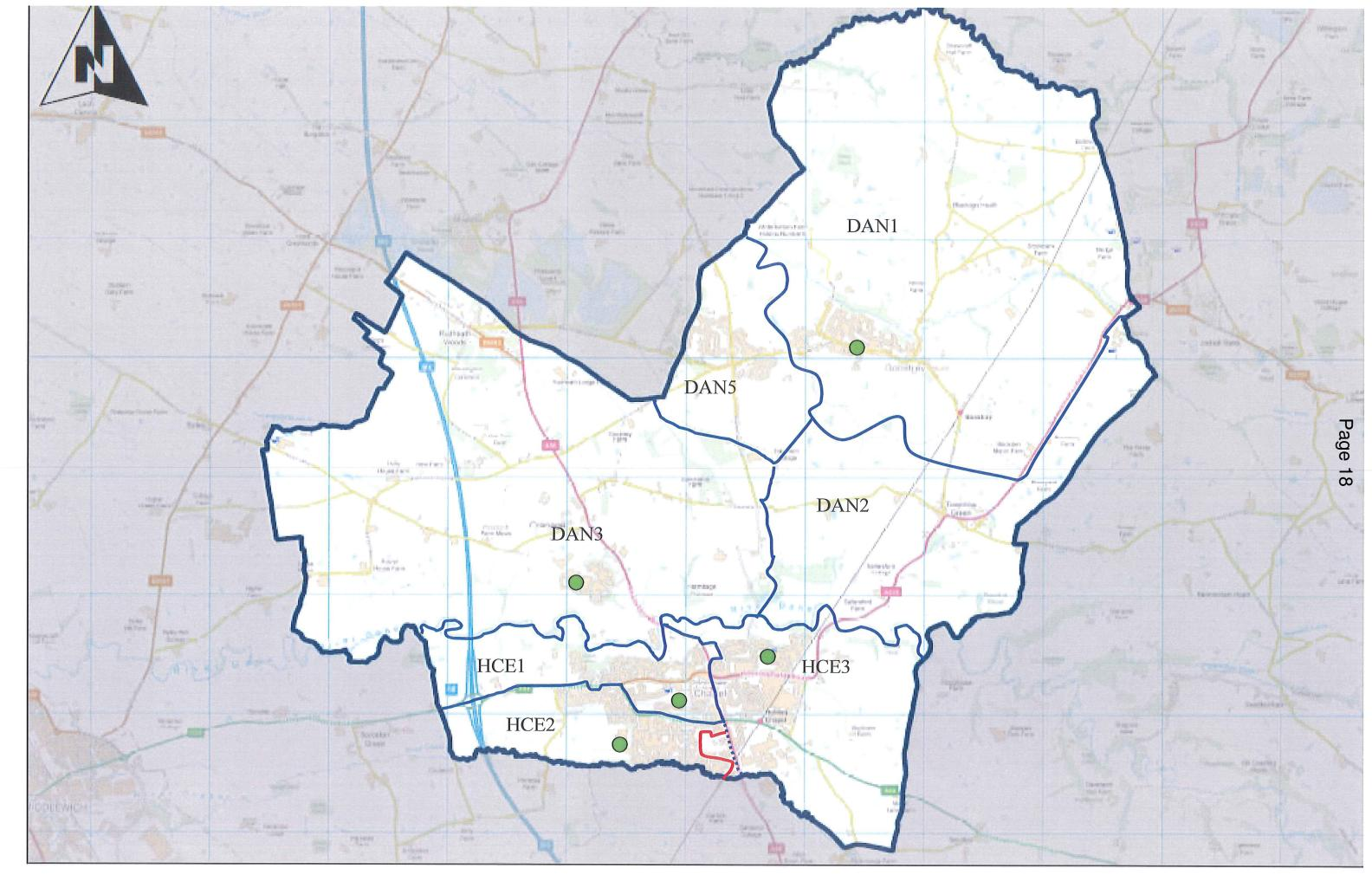










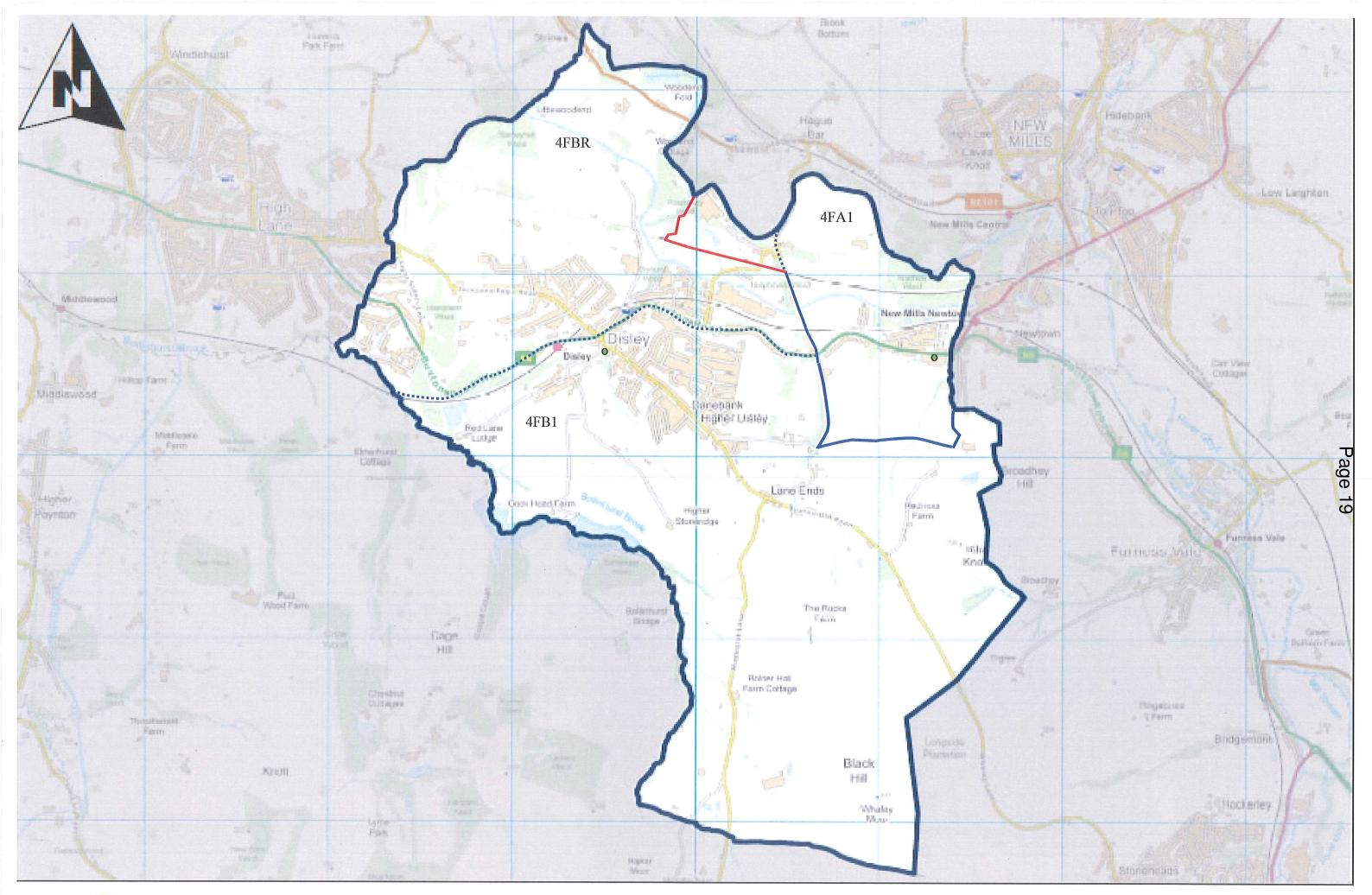




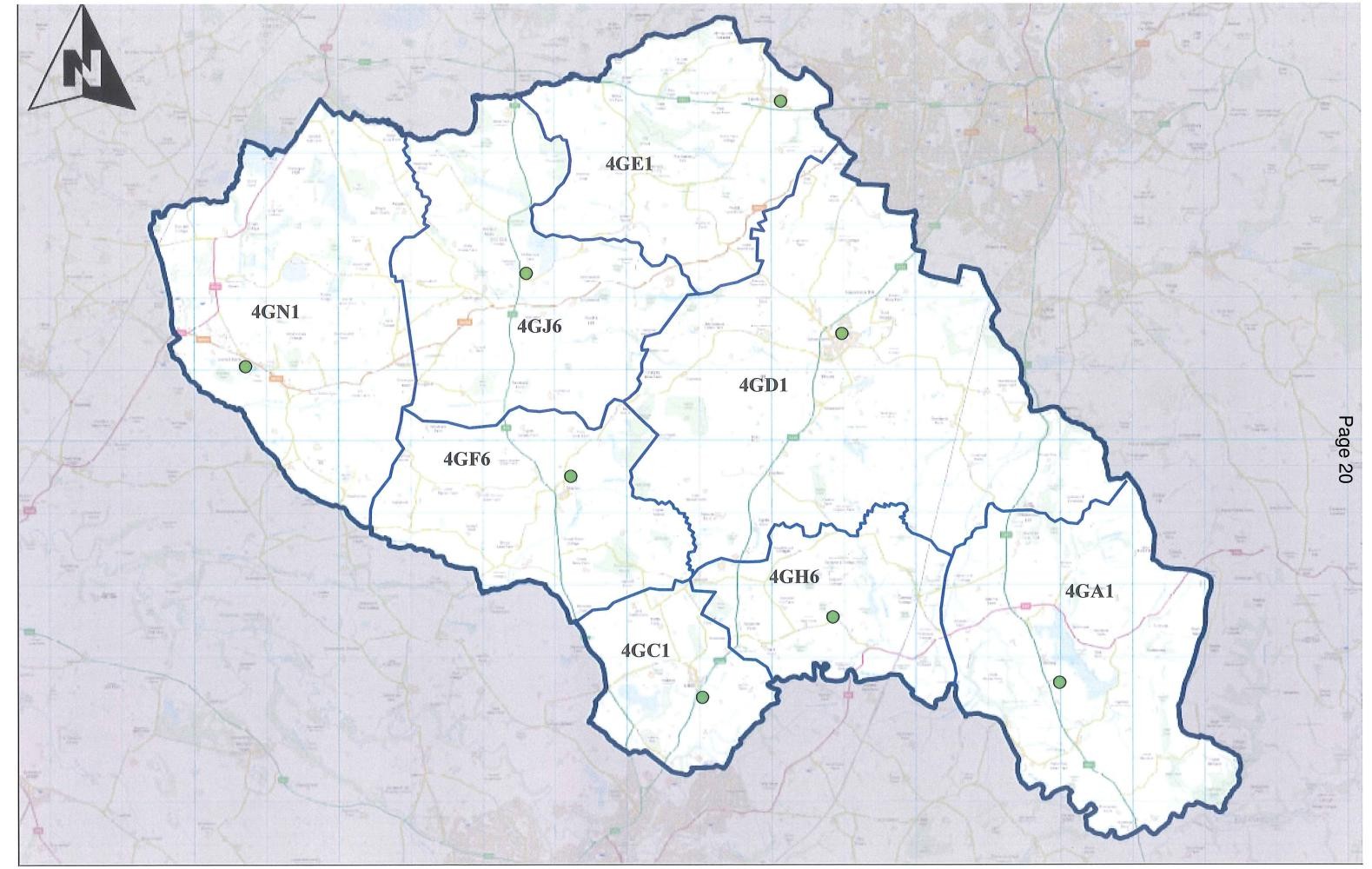
Dane Valley Ward

This map is reproduced from Ordnance Survey material with the permission of Ordnance Survey on behalf of the Controller of Her Majesty's Stationery Office. © Crown copyr Unauthorised reproduction infringes Crown copyright and malead to prosecution or civil proceedings.

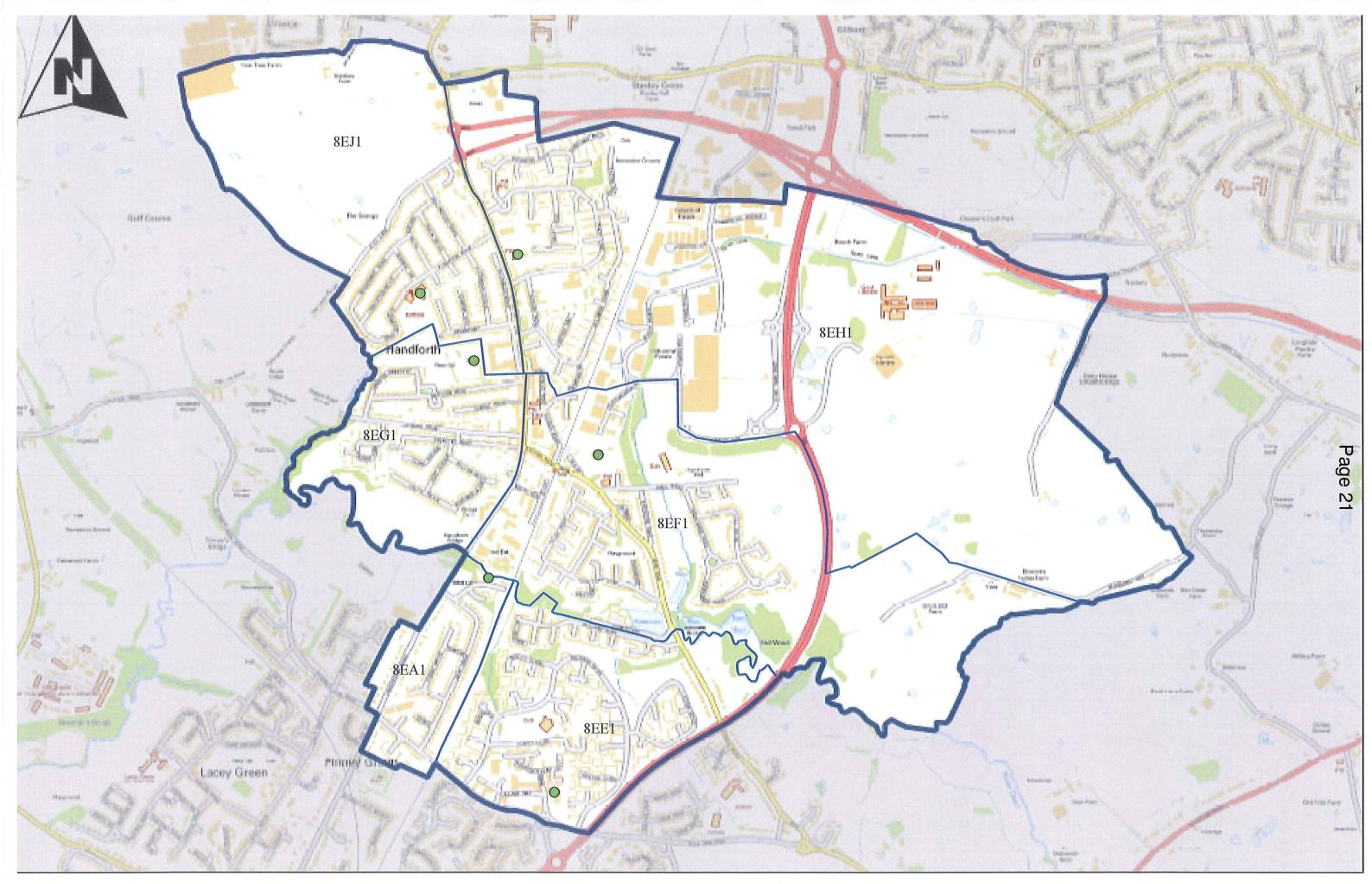
Cheshire East Council. 100049045 2011.











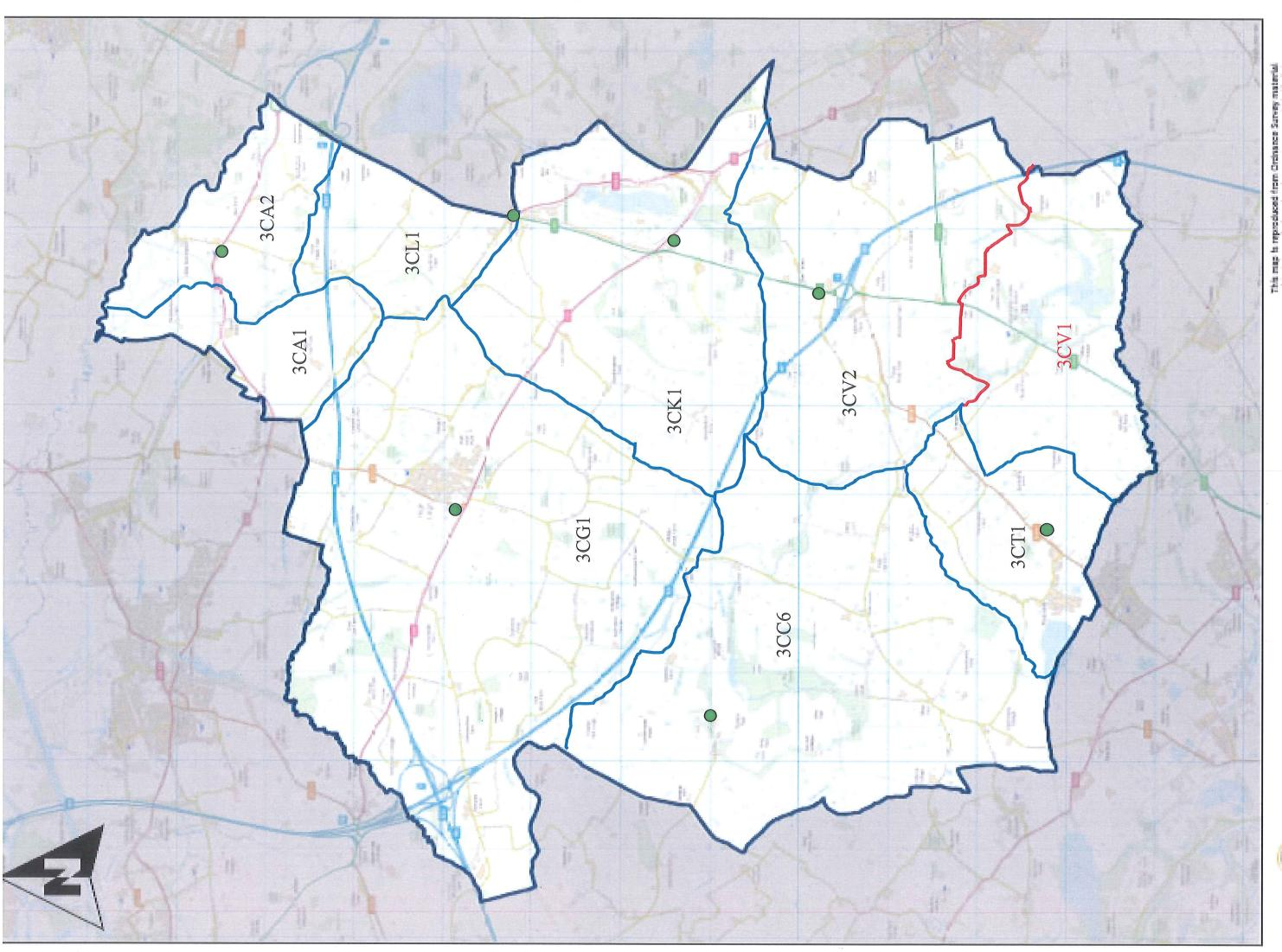






This map is reproduced from Ordinace Survey material with the permission of Ordinace Survey on behalf of the Controller of the Controller of the Controller of the Indianace Survey Office. & Cover capprign. Linearizations against the Indianace opposite and may lead to prosecution or that proceeding.

Checkine Suit Council. 1000/4645 1011.



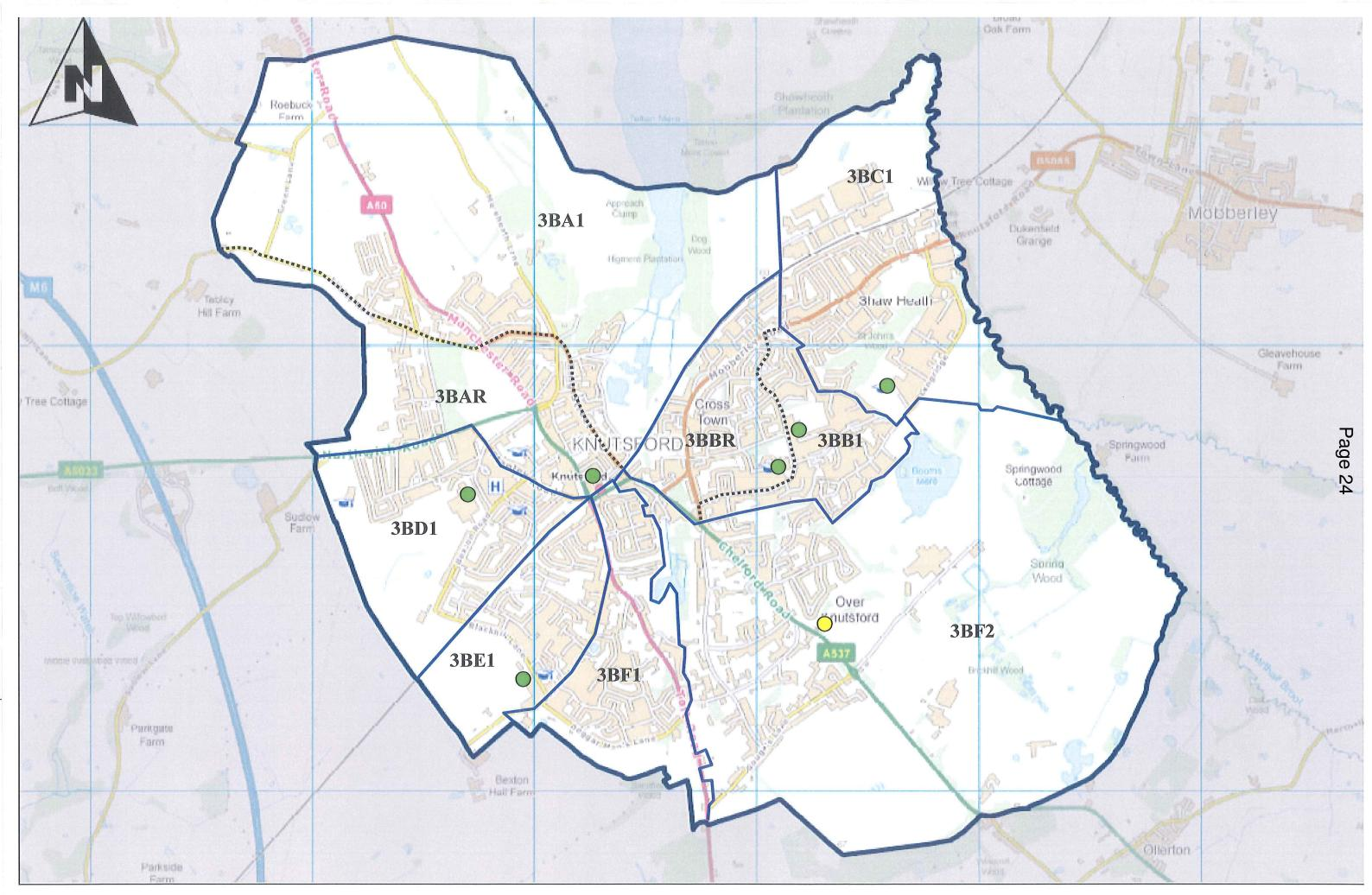


NOT TO SCALE

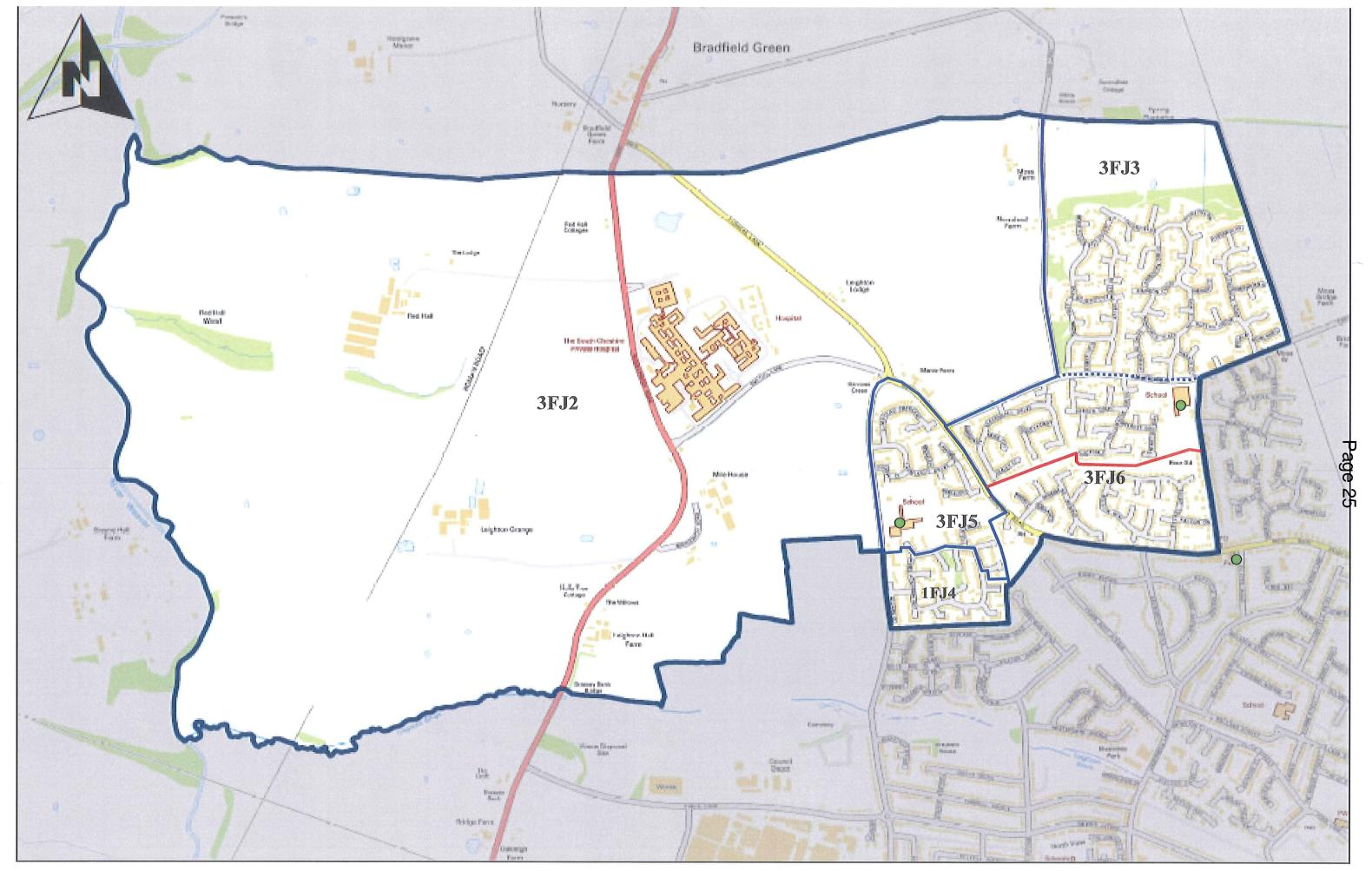
High Legh Ward

with the permission of Ordenze Survey on behalf of the Controller of her Majerity's Satisformy Office. O Coren capy Unauthorhed reproduction infringes Crown capyflight and in lead to prosecution or civil proceedings.

Cherithre East Council. 1000/90045 2011.





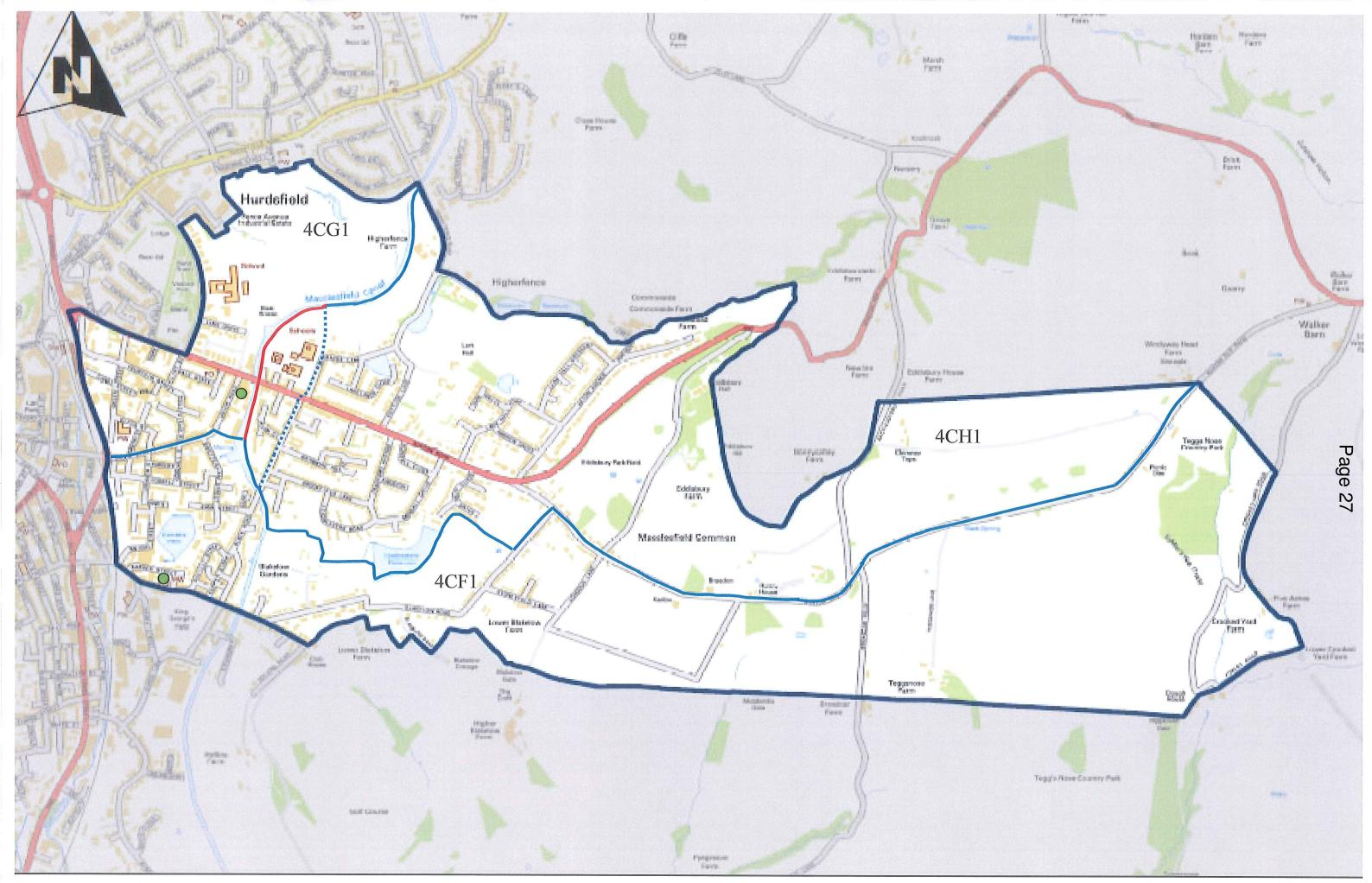




Leighton

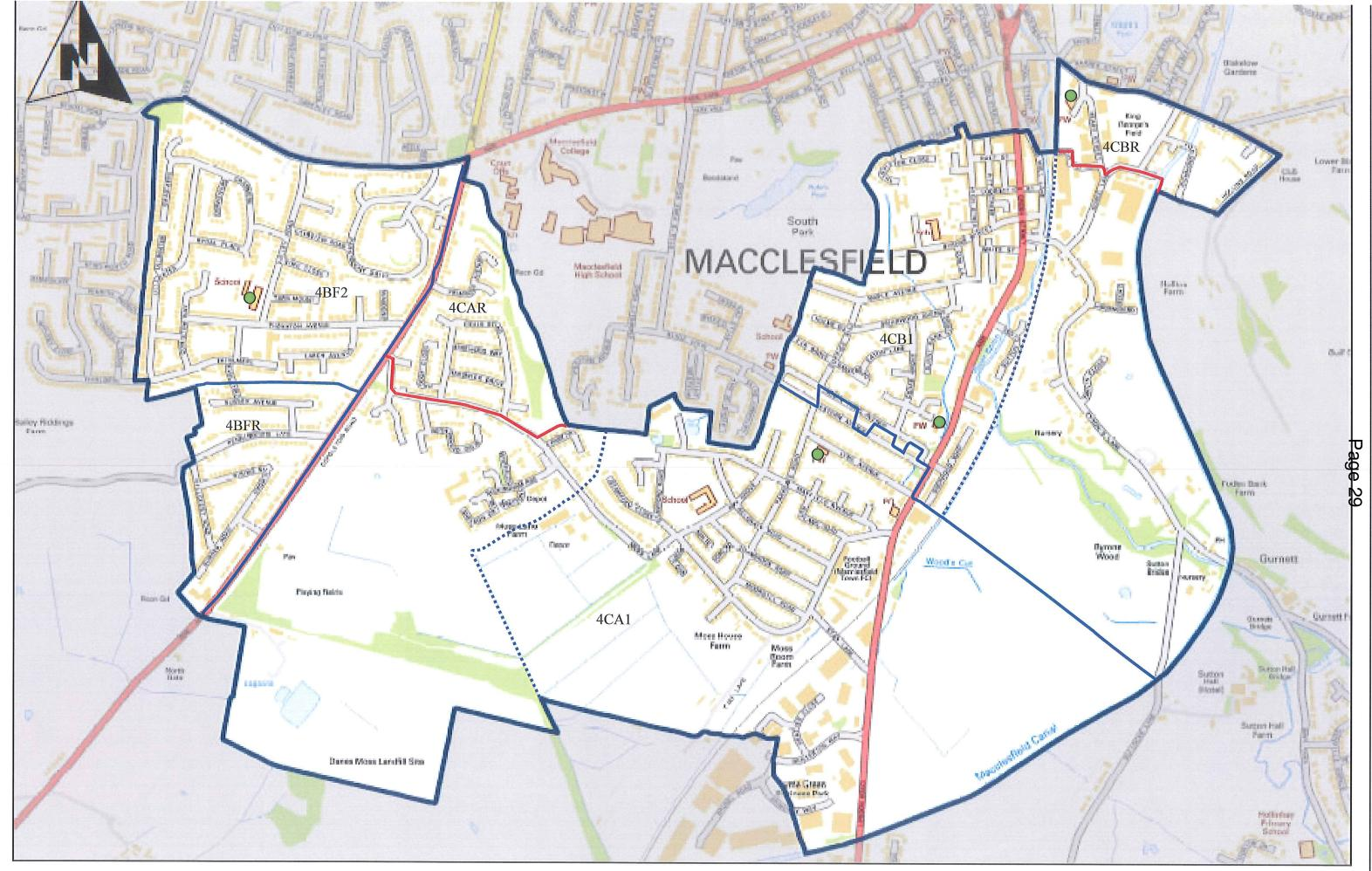
This map is reproduced from Ordnance Survey material with the permission of Ordnance Survey on behalf of the Controller of Her Majesty's Stationary Office. © Crown copyright. Unauthorised reproduction infringes Crown copyright and may lead to prosecution or civil proceedings. Cheshire East Council. 100049045 2011.



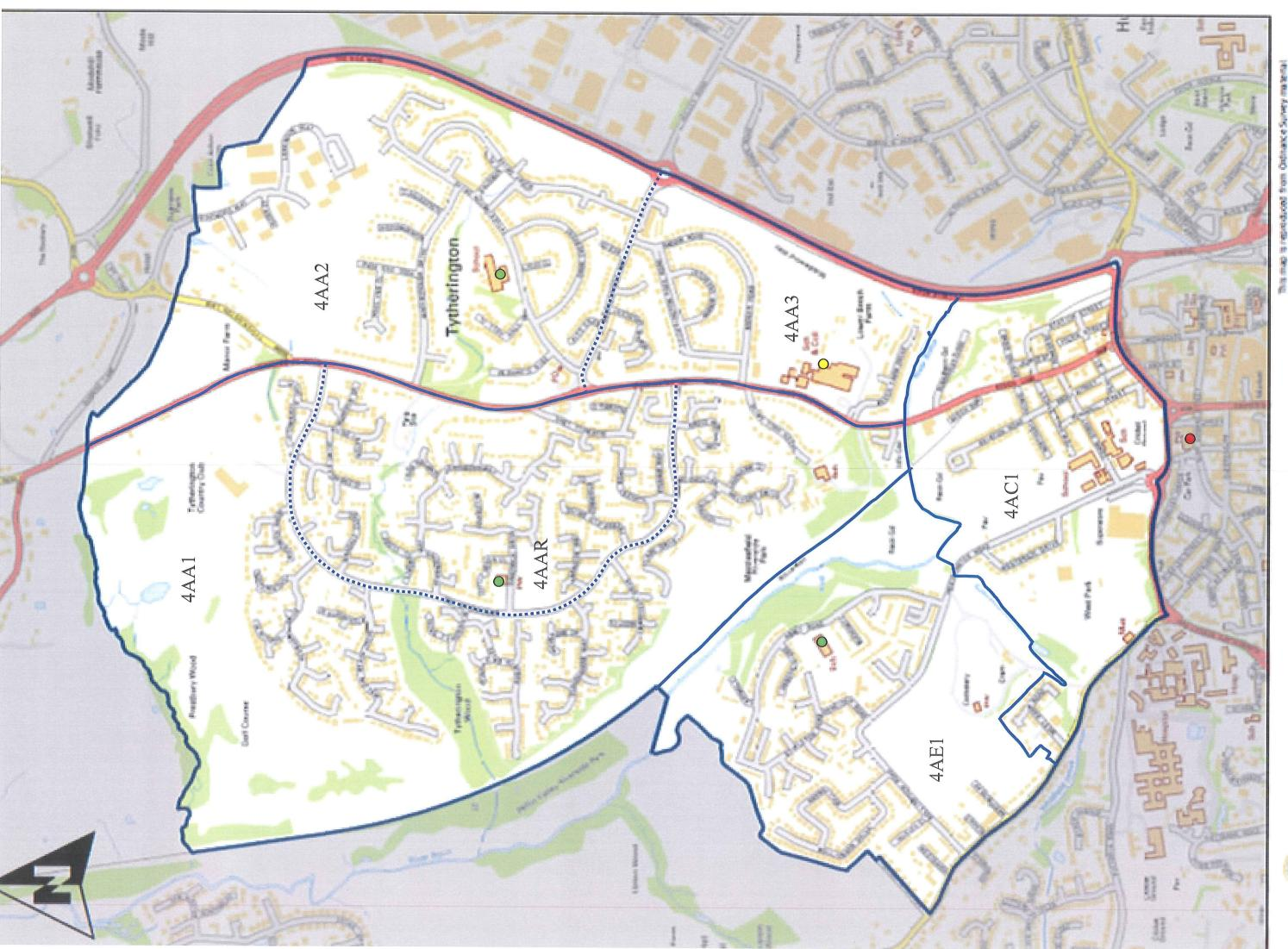




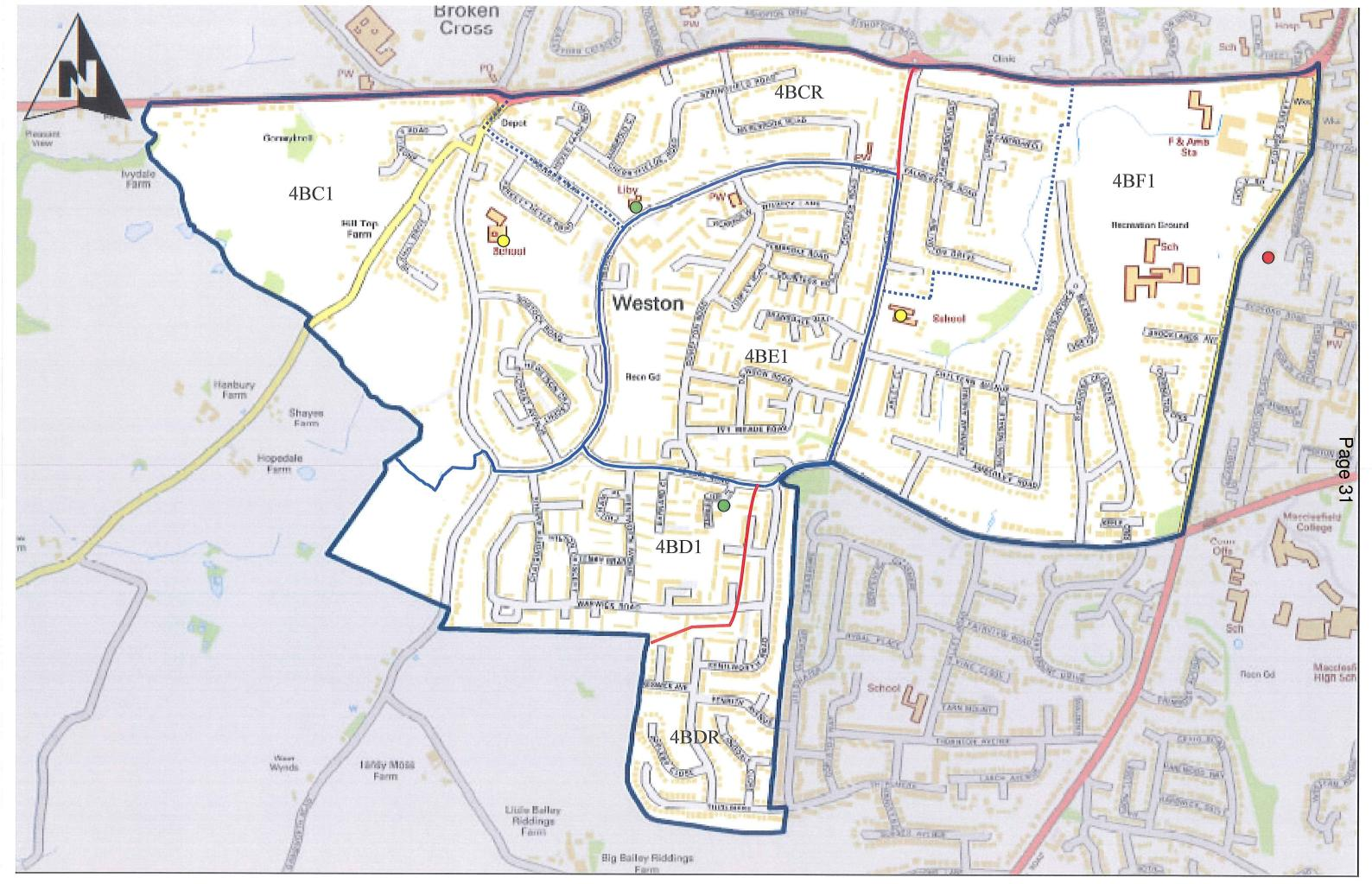








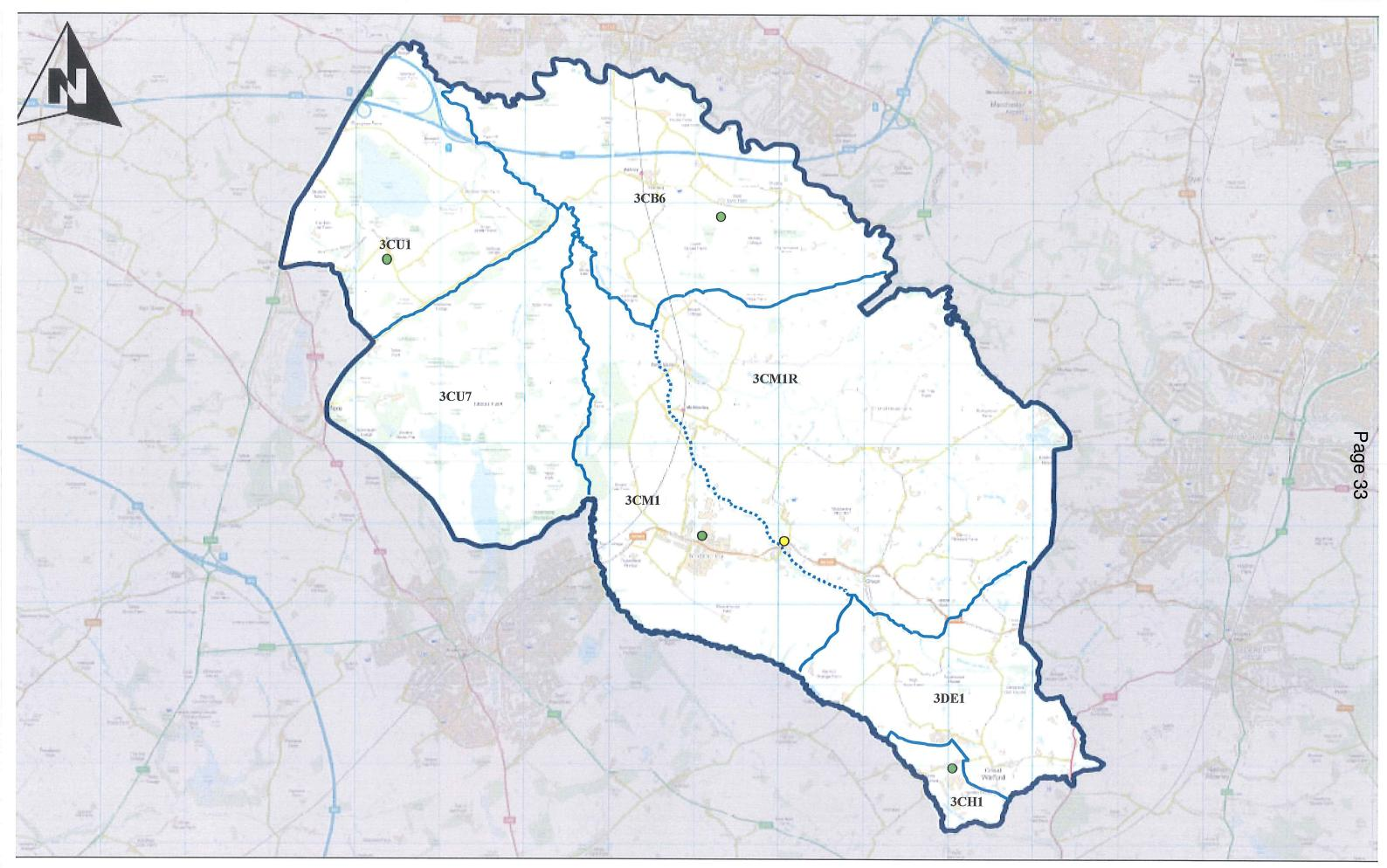








MOTTO SCALE

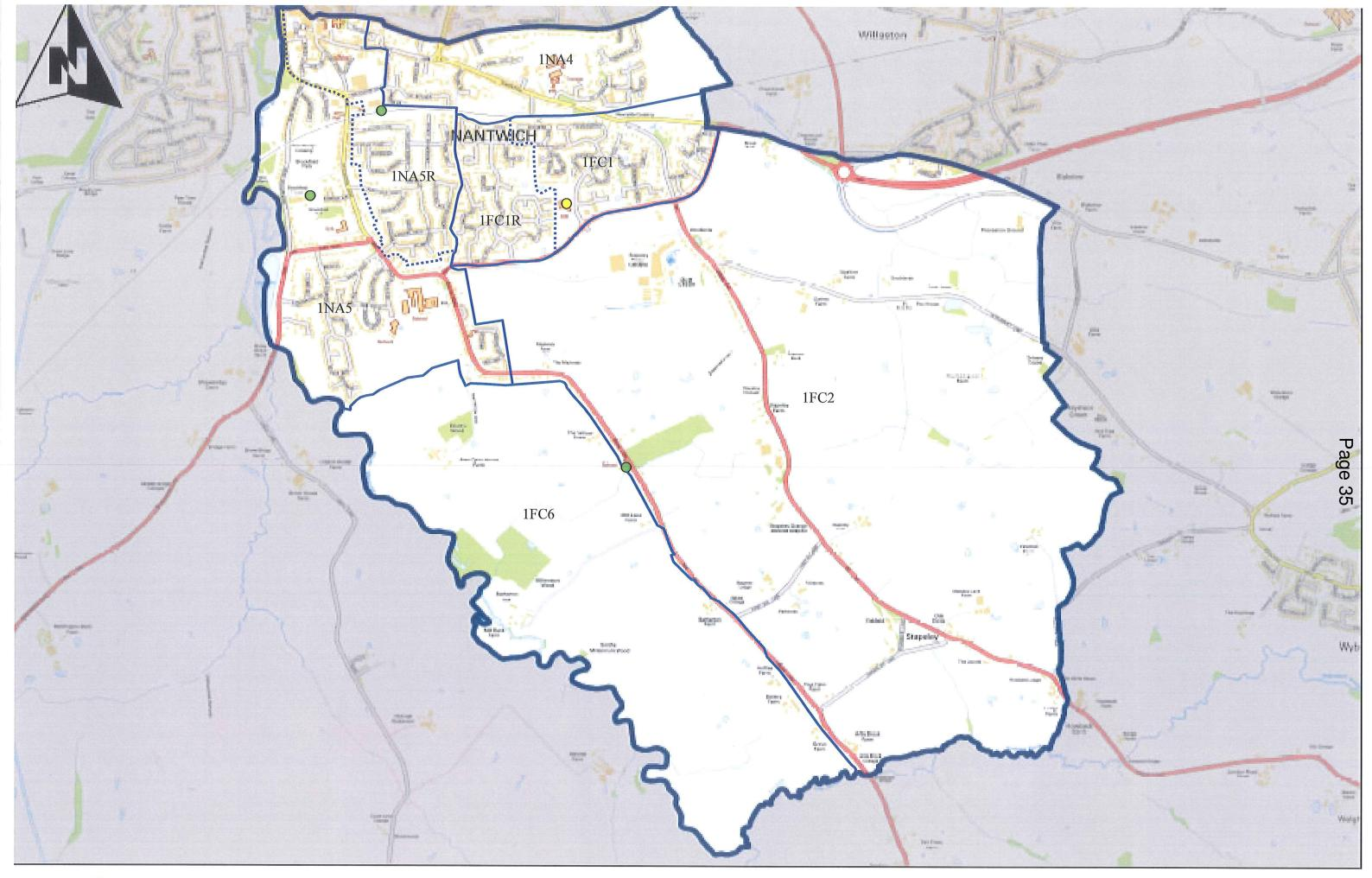




**Mobberley Ward** 

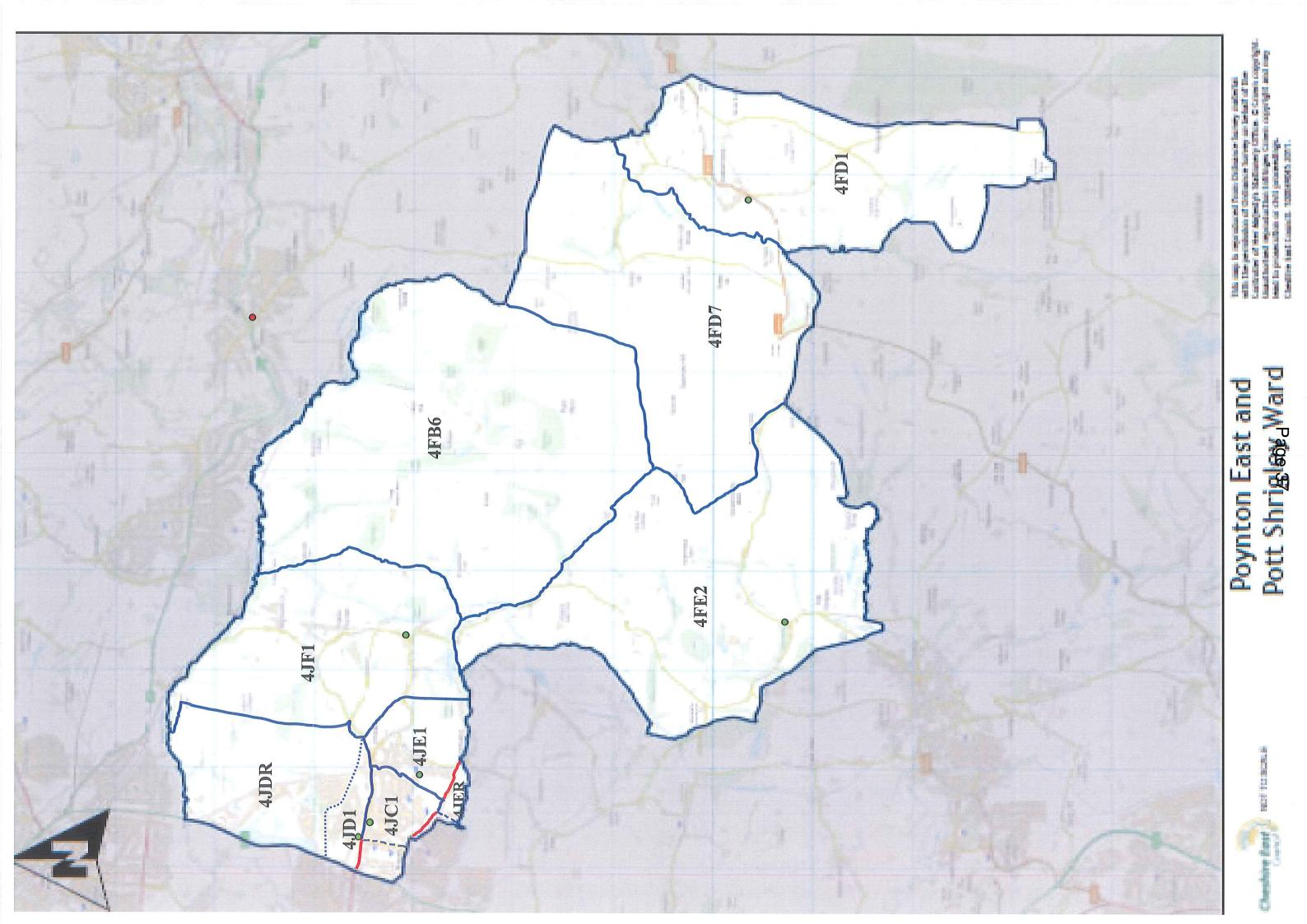
This map is reproduced from Ordnance Survey material with the permission of Ordnance Survey on behalf of the Controller of Her Majesty's Stationery Office. © Crown copyright. Unauthorised reproduction infringes Crown copyright and may lead to prosecution or civil proceedings. Cheshire East Council, 100049045 2011.

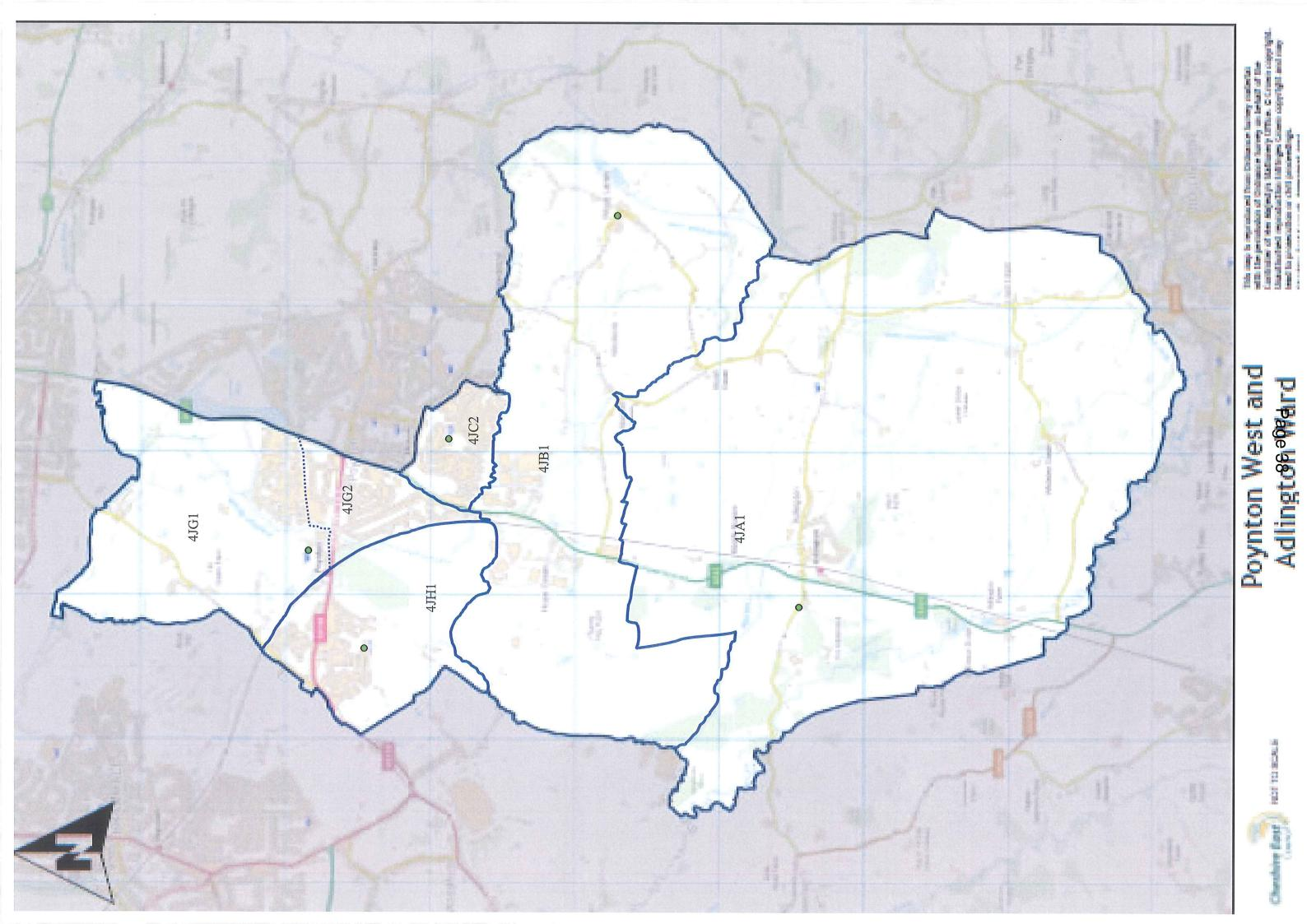




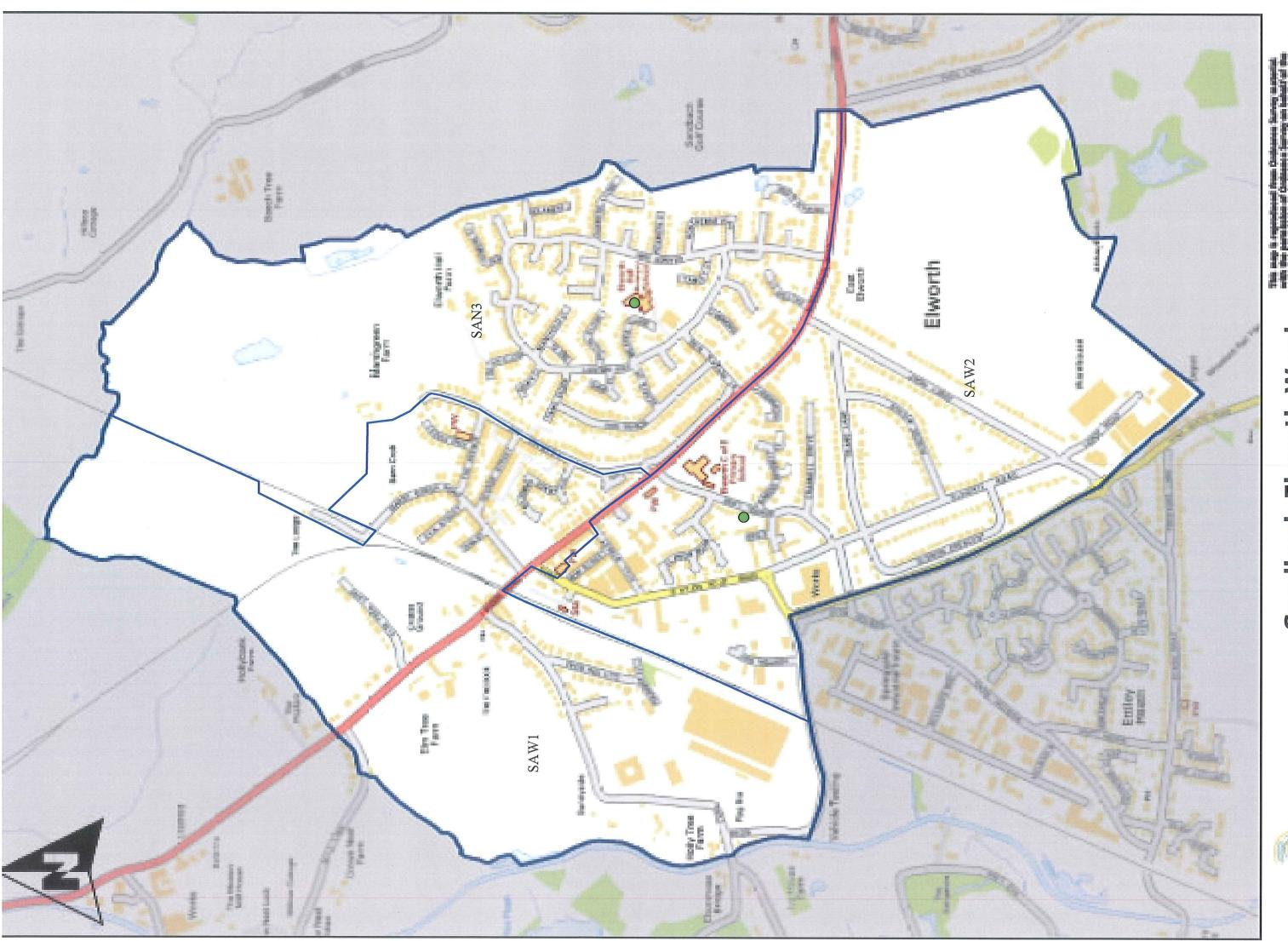




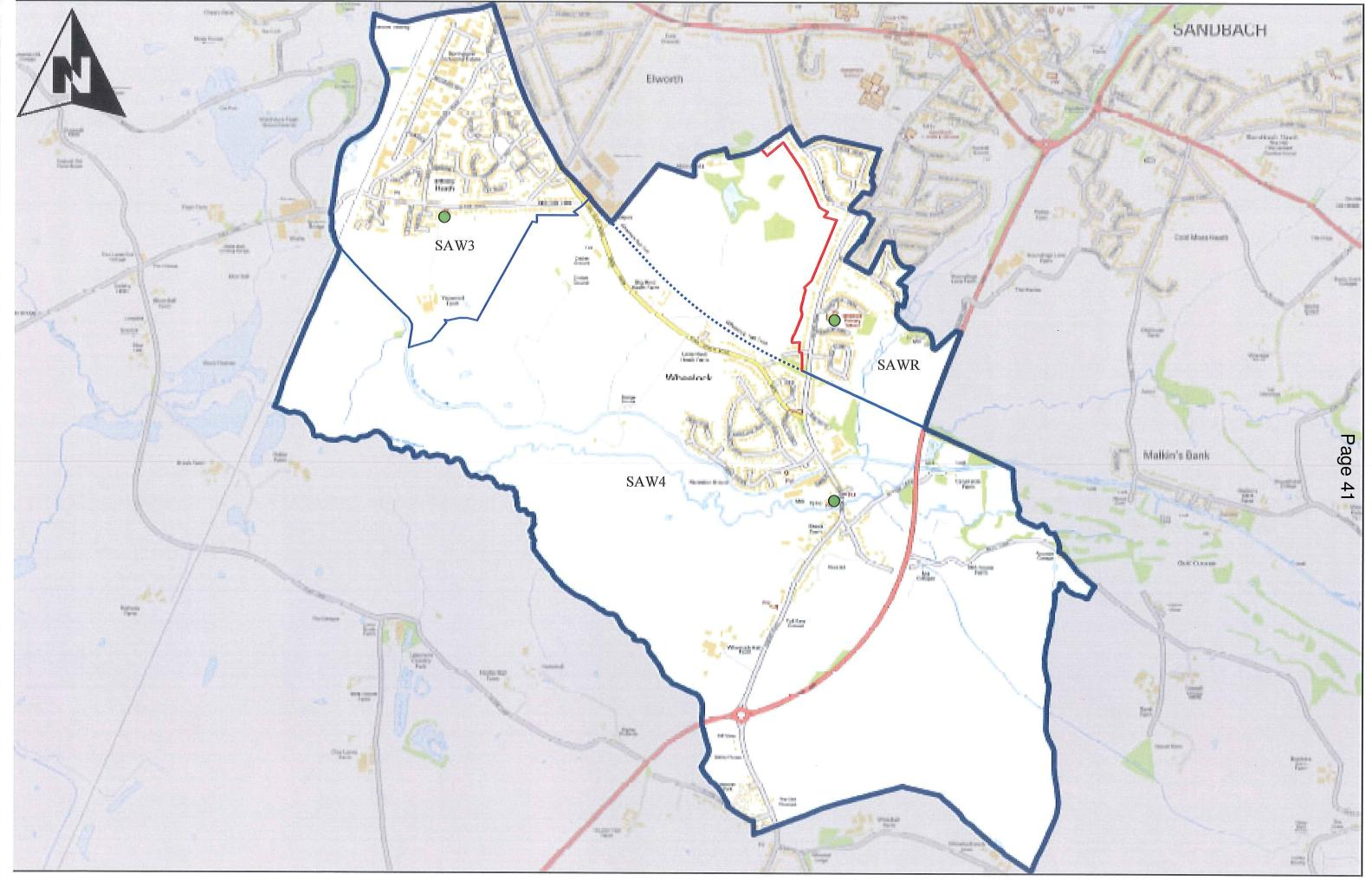




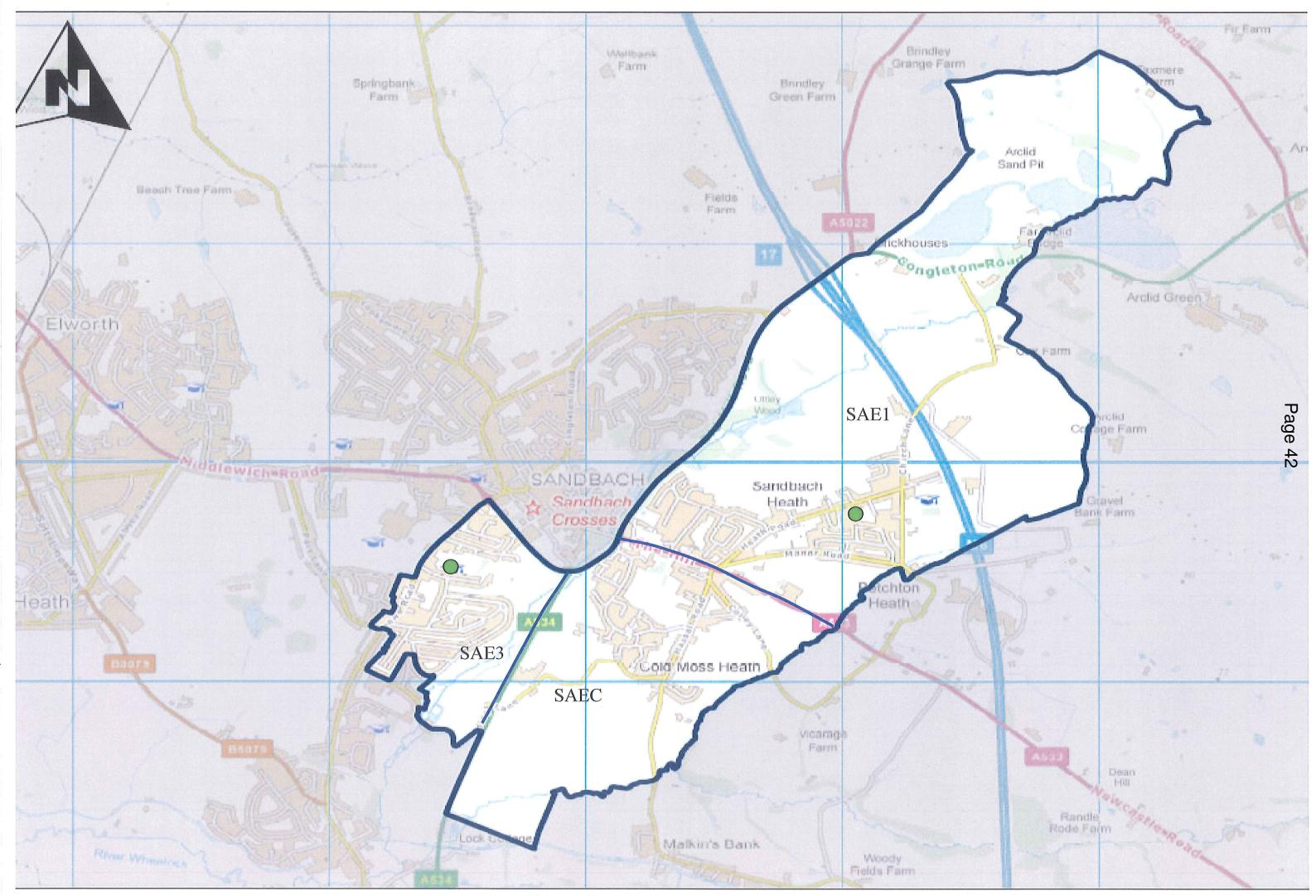


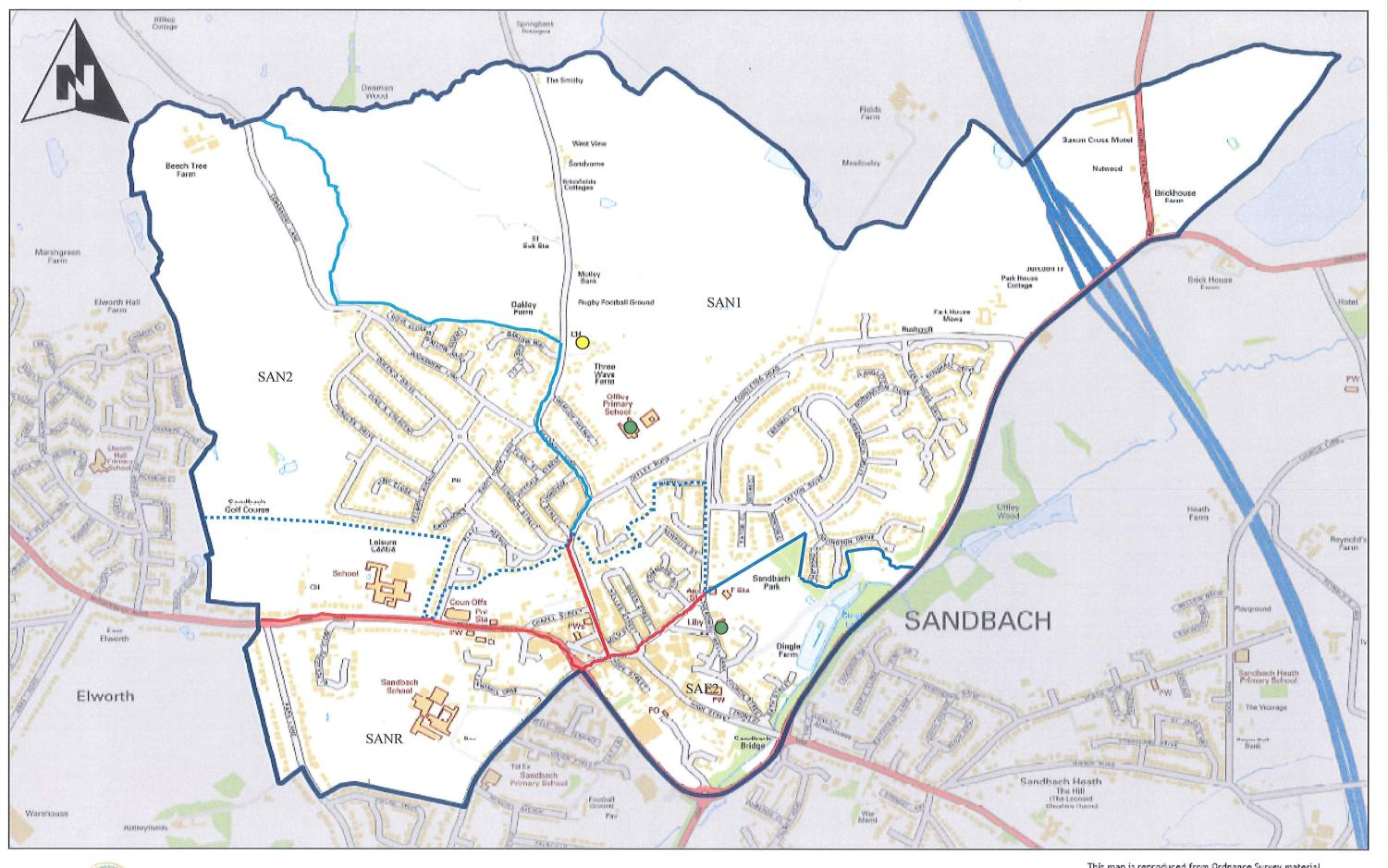












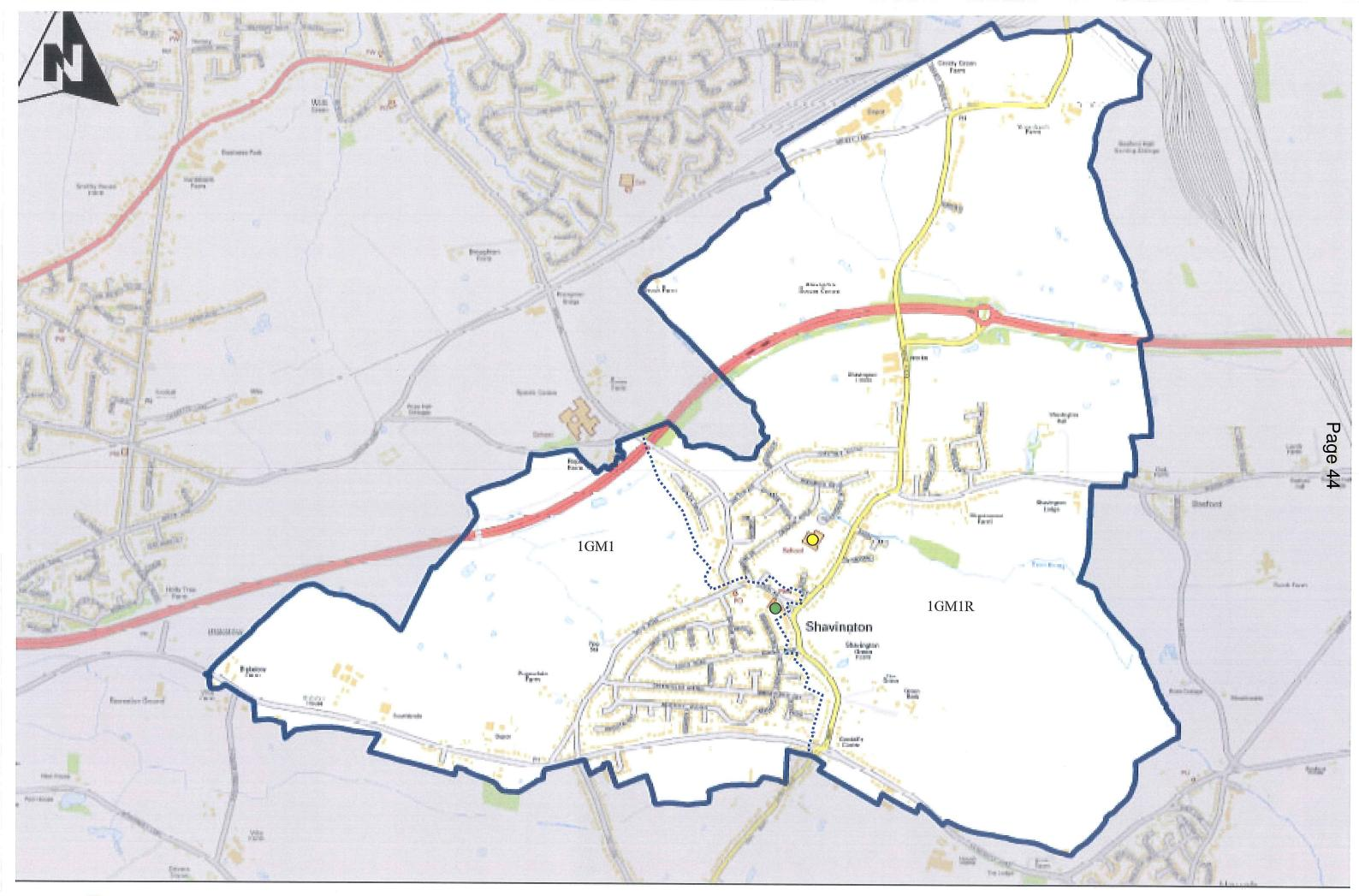


NOT TO SCALE

## Sandbach Town Ward

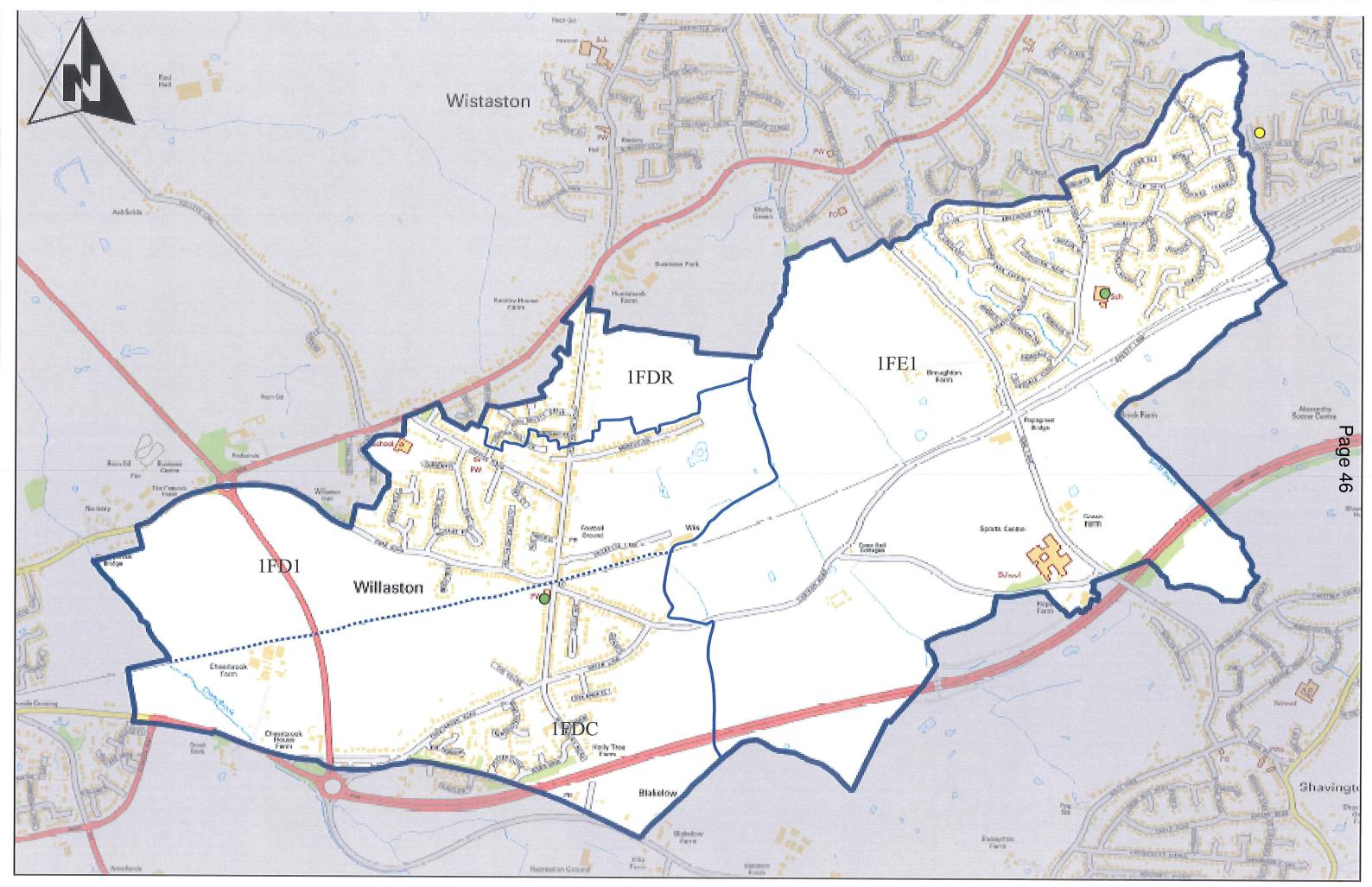
This map is reproduced from Ordnance Survey material with the permission of Ordnance Survey on behalf of the Controller of Her Majesty's Stationery Office. © Crown copyright. Unauthorised reproduction infringes Crown copyright and may lead to prosecution or civil proceedings. Cheshire East Council, 100049045 2011.

I of 1 Inbox - Microsoft Outl... Strand Elreg System Ward Maps Adohe Reader - [San... Adohe Reader - [San... Inbox - Microsoft Outl... Inbox - Microsoft Outl... Adohe Reader - [San... Inbox - Microsoft Outl... Inbox - Microsof

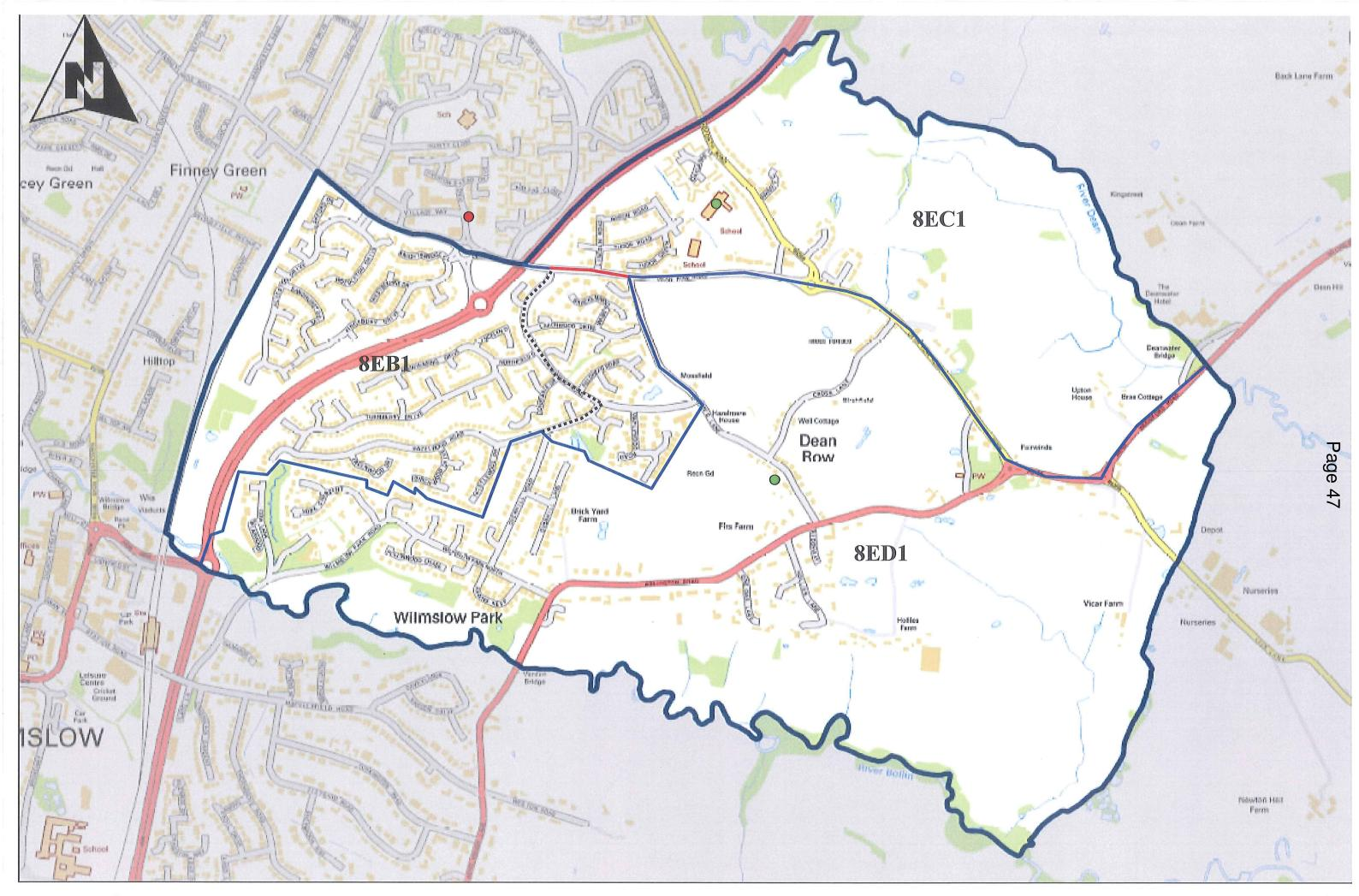




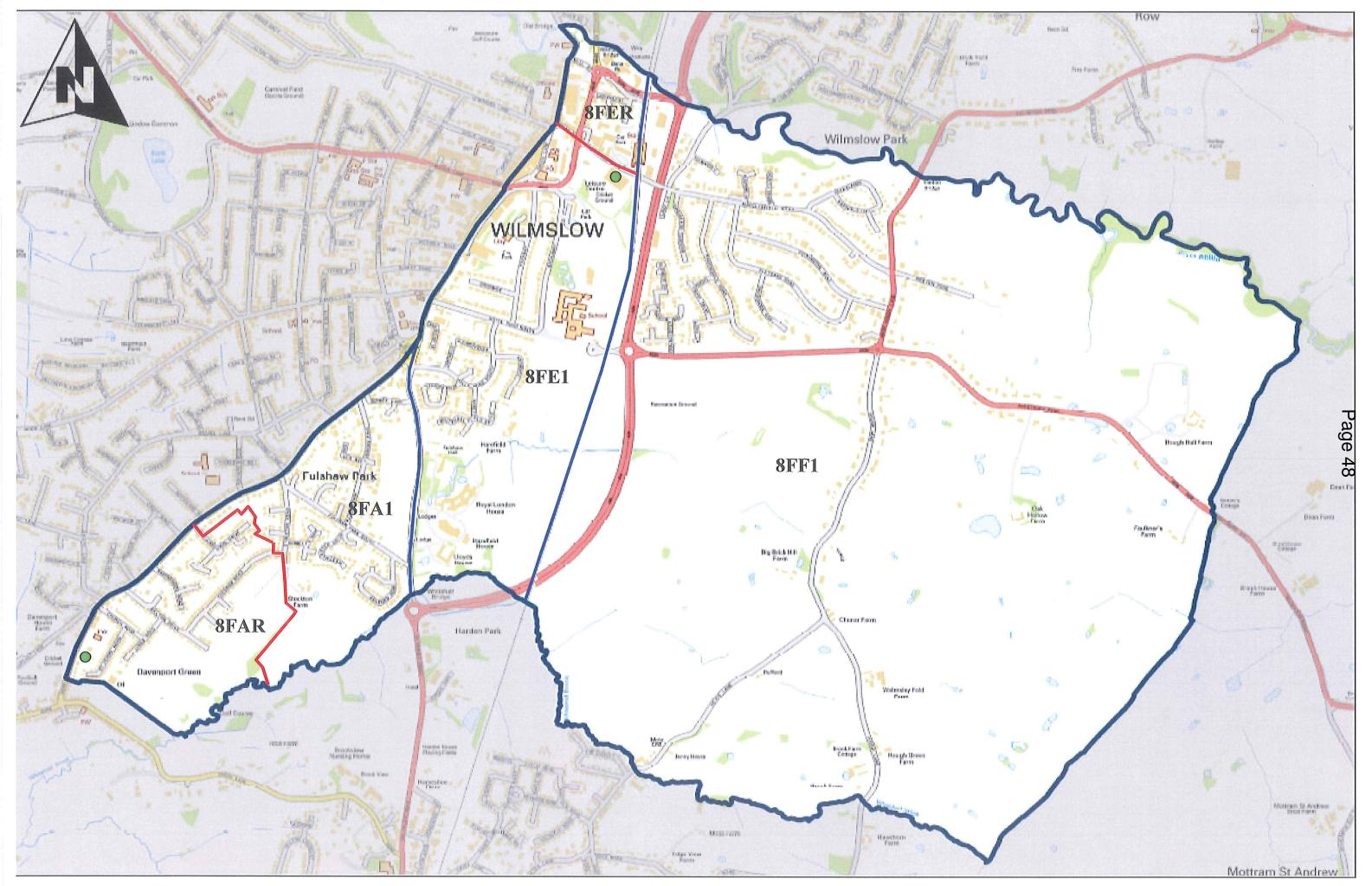




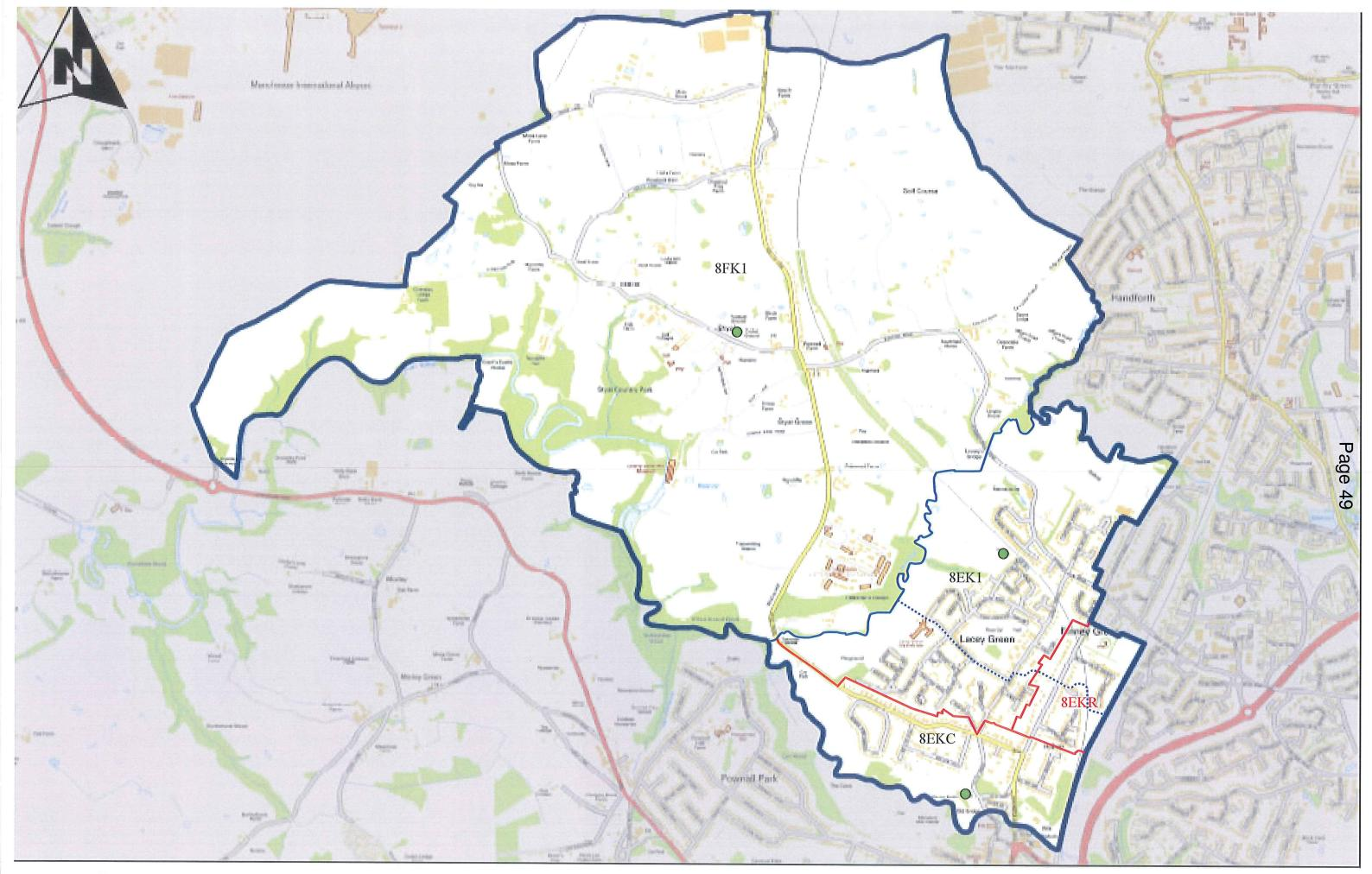




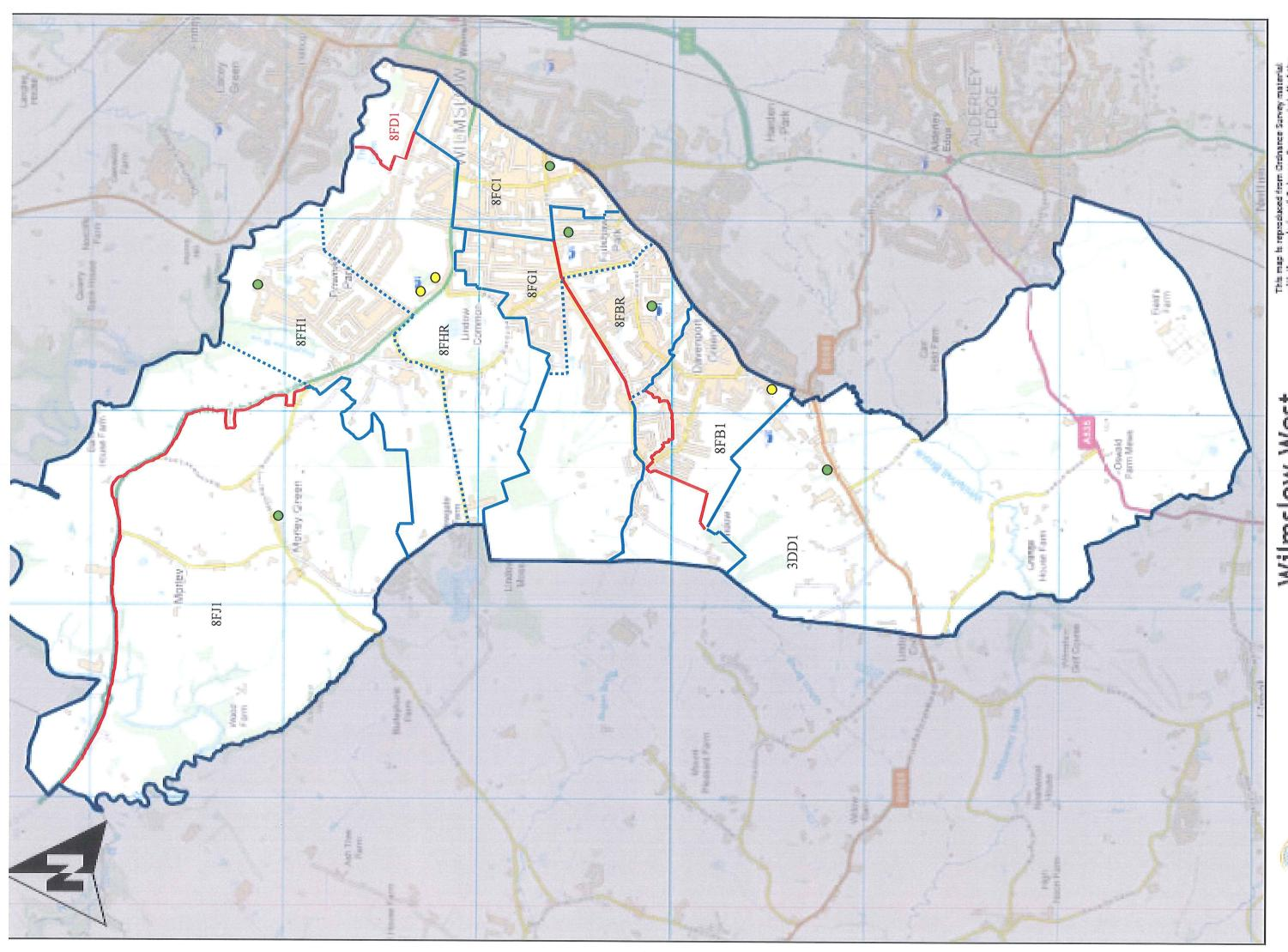






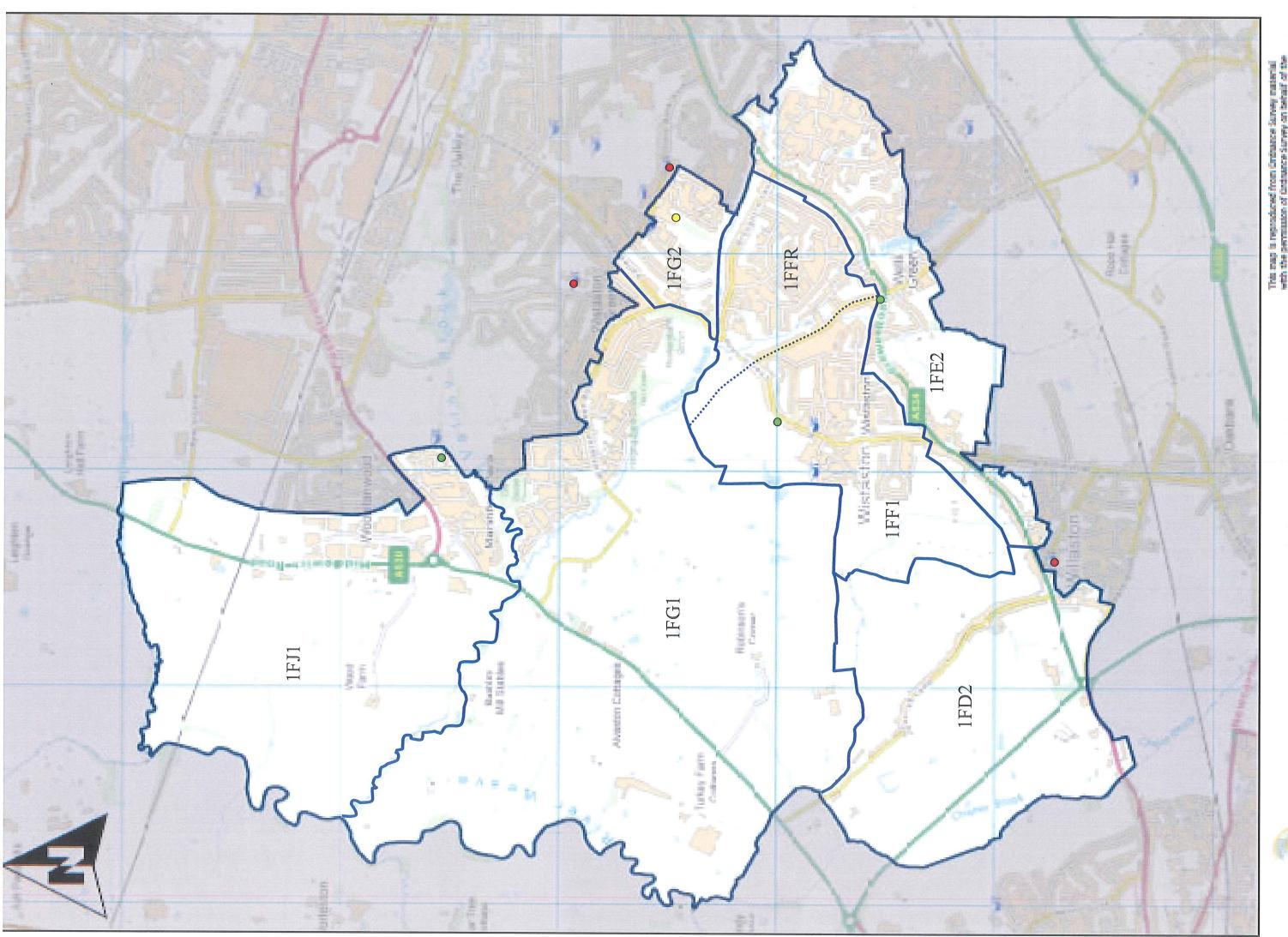






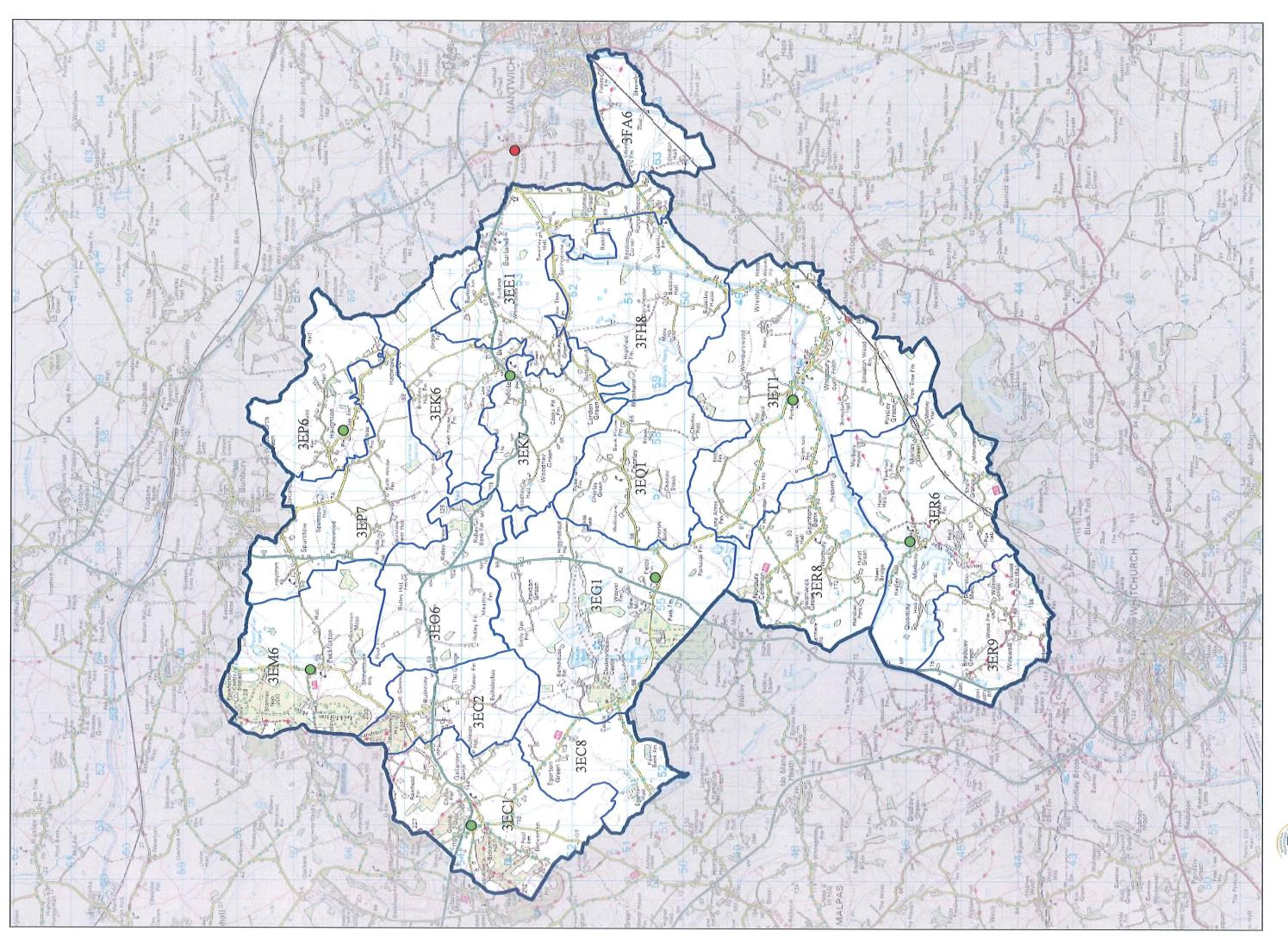


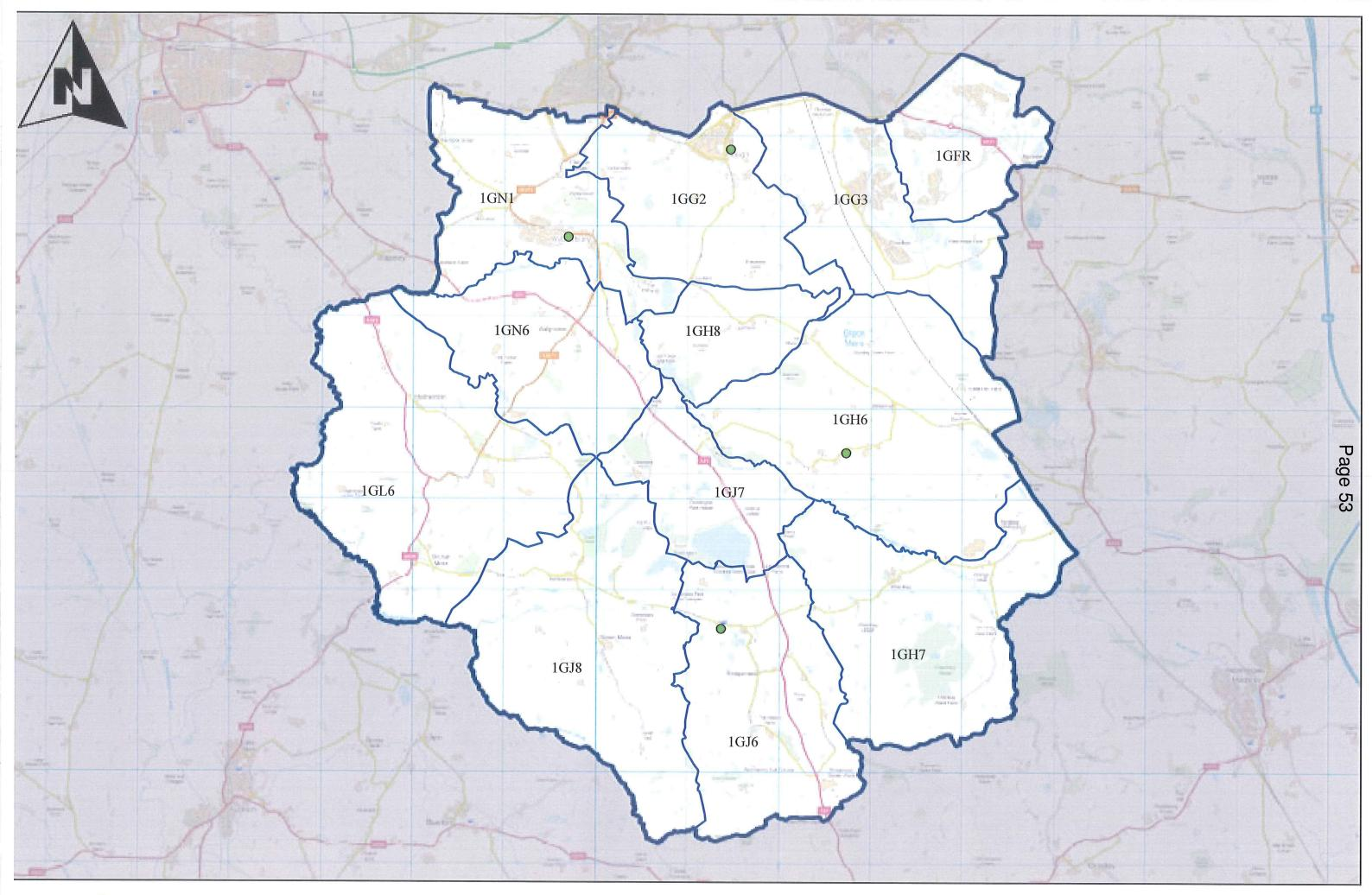
## Wilmslow West and Chorlest













This page is intentionally left blank